City Of HOBOKEN













TABLE OF CONTENTS

01	VISION ZERO PLEDGE	4
02	INTRODUCTION	8
03	WHAT IS VISION ZERO?	10
	HISTORY	11
	PRINCIPLES	11
	HOBOKEN'S VISION ZERO GOALS	12
	WHY DID HOBOKEN EMBRACE VISION ZERO?	14
	WHAT POLICIES AND PLANS INFORMED THIS PLAN?	18
	Hoboken Complete Street Design Guide (2019)	19
	Hoboken Master Plan Reexamination (2018)	20
	Hoboken Bicycle and Pedestrian Plan (2010)	21
04	CRASH ANALYSIS	22
	CORE FINDINGS	23
	SYSTEMIC CRASH PATTERNS	26
	EQUITY ANALYSIS	26
	IMPAIRMENT	26
05	PEOPLE AT THE CENTER	28
	Vision Zero Planning During COVID-19	30
	Vision Zero Going Forward	31
	COMMUNITY ENGAGEMENT	32
	Project Communication	32
	Online Engagement	34
	Vision Zero Videos	42
	5th Street Demonstration Project	42

06	ACTION ITEMS	46
	HOW THE REMAINDER OF THE PLAN IS ORGANIZED	47
	SAFE STREETS	50
	SAFE SPEED	52
	SAFE AND SMALLER VEHICLES	54
	SAFE BEHAVIORS	56
	POST-CRASH INVESTIGATION AND CARE	58
	DATA DRIVEN DECISIONS	60
07	IMPLEMENTATION	64
	WHAT KEY CHANGES ARE IMPLICIT IN THIS PLAN?	66
	WHAT POLICY UPDATES WILL RESULT FROM THIS PLAN?	68
	WHAT PARTNERSHIPS WILL INCREASE THE EFFICACY OF THIS PLAN?	70
80	APPENDICES	72
	APPENDIX A: COMMUNITY SURVEY RESULTS	74
	APPENDIX B: COMPREHENSIVE ACTION TABLES	78
	Safe Streets	78
	Safe Speed	88
	Safe and Smaller Vehicles	94
	Safe Behaviors	98
	Post-Crash Investigation and Care	106
	Data Driven Decisions	108

Acknowledgements

A collaboration between members of the community, the Task Force, and the consultant team have made the following Hoboken Vision Zero Action Plan possible.

Hoboken Vision Zero Task Force

Tiffanie Fisher, City Councilmember and Chair, Transportation & Parking Subcommittee

Emily Jabbour, City Councilmember

Director Ryan Sharp, Hoboken Department of Transportation & Parking, Task Force Co-chair

Lt. John Petrosino, Hoboken Police Department, Task Force Co-chair

Christine Adair, Bike Hoboken

Ron Bautista, Hoboken Resident

Director Chris Brown, Hoboken Department of Community Development

Kimberli Craft, Hoboken City Engineer's Office

Mario Fini, Hoboken Fire Department

Gregory Francese, Hoboken Department of Transportation & Parking

Olga Garcia, Hoboken City Engineer's Office

Director Jennifer Gonzalez, Hoboken Department of Environmental Services

Chetali Khanna, Hoboken Board of Education

Peter Kim, Bike Hoboken

Hector Mojica, Hoboken Parking Utility

Barkha Patel, City of Jersey City

Director Marc Recko, Hoboken Housing Authority

Jose Sieira, Hudson County Division of Engineering

The Hoboken Vision Zero Action Plan, subsequent updates, and accompanying documents are available at <u>vzhoboken.com</u>.




Image: City of Hoboken

VISION ZERO PLEDGE

Because I know my choices matter, I pledge to respect the safety of my community and eliminate all traffic-related injuries and deaths in Hoboken by 2030 by committing the following actions:

I pledge to...









- **Look out by looking up.** While distracted driving is one of the leading causes of crashes, it is also one of the most preventable. Therefore, when I'm behind the wheel, I will keep my eyes on the street.
- Never drive if I am impaired, even slightly, by drugs and alcohol.
- **Drive extra slowly and cautiously around schools and parks.** If I am dropping a child off at school, I pledge to not park in a manner that prevents pedestrians, bicyclists, and other drivers from safely using the street.
- Remember that when I am behind the wheel, my vehicle can take someone's life or cause serious harm, regardless of which user violated the rules.
- Never flee a crash scene and always call 911 if I hit a pedestrian or cyclist.
- Not to exceed 20 MPH in Hoboken, realizing that the likelihood of causing serious injury to a pedestrian increases significantly at speeds above 20 MPH.



Dear Hoboken,

One of the best things that makes Hoboken so special is the walkability of our City. Most trips within our square mile can be taken on foot, as well as by bicycle or by transit. Protecting the health and safety of all users and modes of transportation remains one of my highest priorities as Mayor. That's why in August of 2019, I signed an Executive Order officially establishing Hoboken's Vision Zero program, joining our neighbors in Jersey City and New York City to reimagine and prioritize traffic safety.

Over the past year and a half, we have convened a Vision Zero Task Force, engaged with our community through meetings and online surveys, and performed our most comprehensive analysis of crashes in Hoboken to date. In the middle of this process, through open and slow streets programs, the COVID-19 pandemic demonstrated the critical role our streets play, not only in transporting people, but also as a public space for people to recreate and gather. This is somewhat unsurprising considering the fact that our streets constitute the largest share of public space in Hoboken.

We also learned that despite Hoboken's reputation as a walkable and bikeable community, people walking and biking are disproportionately likely to suffer an injury from a crash in Hoboken. While only eight percent of crashes involve people walking or biking, these people account for 40% of all crash-related injuries. Though crash-related deaths in Hoboken may be relatively rare, it's unacceptable that anyone is killed traveling in our community. Unfortunately, all recent traffic deaths have been pedestrians. Therefore, in order to achieve our

ultimate goal of eliminating all traffic-related injuries and deaths by 2030, we must focus our attention on making the streets safe for our most vulnerable users.

It's important to highlight the fact that throughout your day, you're likely to experience to Hoboken as a vulnerable road user, even if it's just walking from your car to your home or office. Moreover, street improvements, such as daylighting intersections or adding curb extensions, not only make the street safer for people crossing on foot, but they improve visibility for people driving and biking.

Of course, Vision Zero requires that we look beyond just improving the physical street infrastructure and take a holistic view of how systemic changes - such as reducing diving speeds, encouraging safe vehicle design and operation, using data to inform traffic safety decisions, and providing crash victims with the resources they need to recover - are now necessary.

I'm proud to introduce Hoboken's Vision Zero Action Plan. This document will provide a road map to achieving the elimination of traffic-related injuries and deaths by 2030. Thank you to everyone who participated in the process to bring this plan to fruition. Your continued participation will help ensure progress and accountability in achieving our Vision Zero goal.

Sincerely,

Mayor Ravi S. Bhalla

12 avi S. Bhulle



Image: Civic Eye Collaborative



INTRODUCTION

Vision Zero outlines a vision for a safer Hoboken; one in which injuries and deaths resulting from traffic violence are brought down to zero. This vision is rooted in the goal of making Hoboken a safer and more livable city for all residents and visitors.

Hoboken can realize this vision through a series of strategies outlined in this Action Plan. This plan is informed by the Safe Systems approach to Vision Zero, which attempts to bring about safer streets by anticipating human error and accommodating human injury tolerance. Broadly, this approach is centered around measures that reduce opportunities for mistakes through infrastructure and behavioral change and around measures that reduce the chance that mistakes will result in injury or death. This Action Plan is organized along five Safe Systems themes: Safe Streets, Safe Speed, Safe Vehicles, Safe Behavior, Post-Crash Investigation , and Data Driven Decisions. These focus areas recognize that the responsibility and agency to realize Vision Zero falls on many different stakeholders.

The City of Hoboken aims to succeed in achieving Vision Zero within 5 years. Accordingly, this Action Plan focuses on near term recommendations to bring about immediate improvements in traffic safety and make needed systemic changes. Many of the actions outlined in this document can be implemented rapidly. Others are grounded in the understanding that it will take sustained commitment to traffic safety principles to bring about cultural, infrastructural, and policy changes that will be fundamental in realizing Vision Zero. The actions described here are an opportunity for Hoboken to sustainably and effectively move towards a future of safer streets.





WHAT IS VISION ZERO?

History

Vision Zero is a global phenomenon, that started in 1997. It prioritizes public safety in transportation toward the ultimate pursuit of zero traffic injuries or deaths. Vision Zero is grounded in the idea that traffic injuries and deaths are not a 'cost of doing business' and can be prevented through planning and policy.

Principles

Vision Zero principles put safety front and center in transportation planning and operations:

- Traffic deaths and injuries are preventable.
- 2. Human life and health are prioritized within all aspects of transportation systems.
- 3. Human error is inevitable, and transportation systems should be forgiving.
- 4. Safety work should focus on systems-level change above influencing individual behavior.
- 5. Speed is recognized as the fundamental factor in crash severity¹.

Planners, engineers, and policy makers may need to consider tradeoffs in automobile efficiency and speed to achieve road safety for all users.

¹ Tefft, Brian, 'Impact speed and a pedestrian's risk of severe injury or death', (Accident Prevention & Analysis, 2013)

Hoboken's Vision Zero Goals

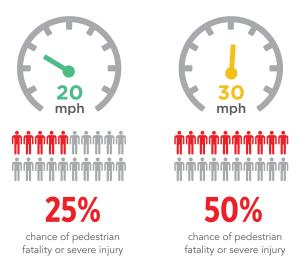
A future with no traffic injuries or fatalities is guided by clear and well-advertised goals. The goals identified here will serve as reminders of the importance of Vision Zero, and its potential to help improve life in Hoboken.

Achieve zero traffic related deaths or injuries by 2030

Adopt a multi-layered approach including safe streets, safe speeds, safe behavior, and post-crash investigation to eliminate all traffic-related injuries and deaths.

Become a city of safe and comfortable streets

Implement street designs and policies that maximize street safety for the most vulnerable road users, such as people walking and biking. Discourage and prevent dangerous driving through changes in culture, policy, and infrastructure.



Source: Tefft, Brian, 'Impact speed and a pedestrian's risk of severe injury or death' (Accident Prevention and Analysis, 2013)

Figure 1: Impact of Vehicle Speed on Crash Severity

Make equitable and context sensitive investments

Using data, direct traffic safety investment to communities where they are most needed. Engage Hoboken residents to build support for Vision Zero and empower them to be active participants in the Vision Zero process.

"We must enact bold, safe streets policies so no one has to endure the experience of being put in harm's way while crossing a street"

- Hoboken Mayor Ravi Bhalla

How will progress in Vision Zero be documented?

The City will monitor the success of Vision Zero efforts using these primary performance measures:

- Safety
 - Frequency and severity of all crashes
 - Number of driving violations
- 2. Comfort
 - Public opinion on safety
 - Speed surveys
 - Mode share

- 3. Equity
 - Distribution of crashes
 - Proximity to high quality bicycle facilities
 - Participation of residents living in communities of concern

Key Terms

Active transportation: Walking (including people using wheelchairs) bicycling, scooting, and using transit.

Community of Concern: Census tracts in Hoboken with a high proportion of households living at or below poverty level.

Equity: The absence of avoidable or remediable differences among people, defined socially, economically, demographically, or geographically.

Vulnerable road users: People who are more likely to be injured in crashes including people walking, bicycling, using scooters, older adults and the very young.

Why Did Hoboken Embrace Vision Zero?



Preventable crashes are occurring on Hoboken's streets

While Hoboken is a walkable city, fatal and harmful crashes continue to occur on its streets, each with lasting consequences for victims. Between 2014 and 2018, there were 4,451 total crashes, ten of which resulted in serious injury and three of which resulted in deaths. Many of these occurred at specific "high crash frequency intersections" at major gateways to Hoboken, primarily as a result of driver inattention. While only eight percent of crashes involved people walking or biking, 40 percent of those resulting serious injury or death did. Preventing these outcomes is both possible and necessary.



Hoboken is Growing

According to U.S. Census Bureau estimates, Hoboken's population increased by approximately 38 percent between 2000 and 2016 to 53,673 people. With a growing population comes rising expectations and increased demand on the transportation system from all travel modes.





Our community is changing

Between 2000 and 2016, Hoboken saw major growth in the number of children and young families according to the U.S. Census Bureau. At the same time, Hoboken is home to many older residents. Safe crosswalks, improved access to parks and schools, and high-quality bicycle facilities are all the more important to create a city in which children, families, and older residents can safely get around.





We travel in a variety of ways

Everyone is a vulnerable road user at some point in their day when they walk or bike to complete a portion of a trip. City streets should be designed in a way that ensures that everyone can have a safely and comfortably travel by foot or by bike, regardless of the primary mode of transportation. In Hoboken, providing for all modes of transportation is particularly important given that the City has the highest transit ridership in the country (over 60 percent of workers in Hoboken commute via transit) and an increasing number of people are choosing to commute by walking or biking.



Our City was designed before automobiles

Hoboken is only 1.28 square miles and is not getting bigger. The street right of way is the largest single land use. Because Hoboken was designed before the automobile with narrow streets and close destinations, the deemphasis of the importance of the automobile would allow for more equal allocation of limited space to all modes of transportation.





Focus on Safety

According to NJDOT crash data, three pedestrians were killed and more than 343 pedestrians and bicyclists were involved in injury-causing crashes in Hoboken between 2014 and 2018. A growing community means that every year, more commuters, children, and families use the City's streets to walk to work, take weekend bike rides, and take family trips to the park. It is important that the City ensure those experiences remain safe and comfortable for all.



Equity Considerations

Traffic violence does not affect everyone in Hoboken equally. The impacts of unsafe streets and driving disproportionately affect people walking and bike, and areas of the City that are home to communities of color and low-income residents. By centering equity in its Vision Zero efforts, Hoboken can simultaneously improve traffic safety while becoming a fairer city.





Jersey City and New York City have Vision Zero Initiatives

Hoboken's neighbors are already well underway in pursuing Vision Zero goals of their own. New York City adopted its Vision Zero policy in 2014 while Jersey City adopted its own Vision Zero policy in 2018. Both cities still have much to do to achieve Vision Zero but have made meaningful improvements in street design and traffic safety policy since beginning their efforts. Hoboken has an opportunity to become a key partner in regional Vision Zero efforts, and even to set an example of success to its peers.




Vision Zero supports other City initiatives and goals

In making Hoboken a safer city for all modes of transportation, Vision Zero will help the City achieve environmental, social equity, and public health goals. A safer and more comfortable walking and biking environment is key to enabling and incentivizing people to use alternatives to the car, and thereby reduce transportation-related emissions produced in Hoboken. Associated reductions in air pollution and in crashes will also save lives and prevent negative health outcomes. A more balanced transportation system will better enable people of all socio-economic backgrounds to travel through Hoboken, thereby expanding opportunity and improving quality of life.

What Policies and Plans Informed This Plan?

In developing this Action Plan, the City of Hoboken looked to the work that has already been done to improve traffic safety. Past planning efforts provide critical insight into the ongoing traffic safety challenges facing the city, community desires for improvement, and the types of strategies and policies Hoboken has already put into place relating to traffic safety. The policies and plans assessed include:

Hoboken Complete Street Design Guide (2019)



Goals and Outcomes

• Improved Safety

- o Reduced frequency and severity of crashes (vehicle, pedestrian and bicycle)
- o Maintained or improved emergency vehicle response times
- o Reduced moving vehicle violations
- o Progress toward the city's Vision Zero goals

Increased Equity

- o More people live and work within proximity to high-quality pedestrian and multimodal facilities
- o Increased bicycle parking provided

Improved Transportation System Effectiveness

- o Increase in transit ridership
- o Increase in bicycle and pedestrian mode share
- o Reduced single-occupancy-vehicle commute share
- o Improved user experience (via surveys)

• Improved Transportation System Reliability

- o Fewer blocked multimodal facilities
- o Improved parking compliance
- o Improved transit reliability
- o Improved resiliency and sustainability
- Increase in the City's total stormwater retention capacity due to addition of green infrastructure elements



Accommodate innovation

- o Total number of pilot projects conducted
- o Increased use of shared mobility modes

Vision Zero Recommendations

The Complete Streets Design Guidelines made recommendations that are directly relevant to the eventual implementation of Vision Zero actions, and which have been built upon in this Vision Zero Action Plan.


- The identification of priority intersections:
 - o This Vision Zero Action Plan used crash data to identify high-crash intersections and recommends several Vision Zero actions that reduce the likelihood and harm of crashes at

- these priority locations. These actions include improved enforcement of illegal parking in intersection sight lines, the development of infrastructure to slow vehicles at intersections, and the legalization and use of cameras to enforce against illegal red-signal running.
- The use of Special Focus Overlays to prioritize traffic safety measures such as protected bike lanes, curb extensions, and high-visibility crosswalks.
 - o This Vision Zero Action Plan used crash data to identify high-crash corridors and makes several recommendations that aim to enable the kinds of corridor safety projects identified in the CSDG. These include recommendations to complete implementation of CSDG projects (Figure 2), prioritize the completion of bicycle network connections, and create long-term 'slow streets'.

Figure 2: 9th Street & Grand Street CSDG priority intersection




Hoboken Master Plan Reexamination (2018)



The Hoboken Master Plan Reexamination explicitly cites the adoption of a Vision Zero Action Plan. It suggests a need to adopt lower speed limits (such as a city-wide 20 mph speed limit) and an educational campaign directed at residents, businesses, students, and community organizations about bike safety and laws, safe streets laws, and driver safety. This Vision Zero Action Plan has directly incorporated these recommendations in prescribing action items to reduce speed limits and conduction Vision Zero educational campaigns.

The Master Plan Reexamination also includes references to traffic safety data and includes the recommendation that, "The City should regularly assess accident data, identify crash hot spots, and prioritize improvement areas. Improvements should be funded either from budget appropriations or through grants that fund safe streets improvements". Data analysis is a critical component of a Vision Zero Action Plan and many of the actions outlined in this Action Plan are designed to improve the collection, analysis, and dissemination of data relating to Vision Zero.

Hoboken Bicycle and Pedestrian Plan (2010)



The Hoboken Bicycle and Pedestrian Plan provided an overview of the active transportation goals that Hoboken has aspired to for upwards of 10 years. The Plan outlines the following goals.

Goals

- Increase the number of people walking and bicycling in Hoboken.
- Modify the speed of traffic through design and enforcement so that the rate of speed travelled is consistent with encouraging bicycling and walking throughout the City.
- Establish safe and consistent access to recreation, schools, shops, library, transit, etc., for all people of all ages and abilities.

- Make car-free travel the preferred option to any destination in the City.
- Improve and promote bicycle and pedestrian safety and security in Hoboken.

Traffic Safety Issues and Opportunities

While now ten years old, the Bicycle and Pedestrian Plan continues to provide a basis for understanding and addressing traffic safety issues in Hoboken. The plan identified a range of shortcomings related to presence and quality of walking and bicycle facilities, notably a lack of safe crosswalks and discontinuous sidewalks and bike lanes.

Since the Bicycle and Pedestrian Plan was adopted, Hoboken has remedied many of these issues by upgrading intersections to feature leading-pedestrian intervals (LPIs), installing new crosswalks at high-volume locations, daylighting intersections, and building new protected bike lanes. These improvements have reduced the occurrence of potentially unsafe behaviors such as walking against traffic signals or biking against traffic.

Many of the issues identified in the Bicycle and Pedestrian Plan remain unsolved in Hoboken. Notably, there are still gaps in the bicycle network, speeding continues to occur on Hoboken's street network, and illegal parking in bike lanes and in sight lines at intersections remains problematic. Remaining issues surfaced in the Bicycle and Pedestrian Plan were carried forward into this Vision Zero Action Plan, which recommends several actions to improve and expand the bike network and better prevent speeding and dangerous parking behaviors.





CRASH ANALYSIS

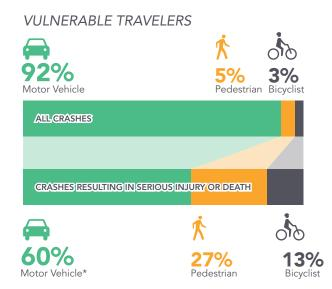
This action plan is informed by an analysis of crashes occurring in Hoboken between 2014 and 2018, the most recent five years for which data are available. This information has been used to identify locally specific patterns and hot spots and develop strategies to prevent future crashes. Over 4,400 crashes occurred in Hoboken during this time, of which 13 resulted in death or serious injury.

Core Findings

Crash Severity by Mode

The vast majority of crashes in Hoboken involve only vehicles, but the physical protections afforded to drivers by their vehicles mean that most of these crashes are not severe. On the other hand, crashes involving people walking or biking are much more likely to have a severe impact on these

more vulnerable road users. While only eight percent of crashes in Hoboken over the 2014-2018 time period involved a person walking or biking, 40 percent of them resulted in serious injury or death. This disparity in crash severity by mode is a key reason that Vision Zero is important in Hoboken.



People walking and bicycling are involved in 8% of all crashes but 40% of those resulting in serious injury or death.

Figure 1: Crash Severity by Mode

High Crash Segments

Forty percent of Hoboken's injury and deadly crashes occurred on only ten corridors during this time. These high crash corridors experienced three or more crashes per block between 2014 and 2018. the corridors with the most crashes include:

- Willow Avenue between Weehawken and 14th Street
- Washington Street between 1st Street and 4th Street
- Newark Street between Harrison Street and Observer Highway and River Street and Bloomfield Street
- 15th Street between Willow Avenue and Hudson Street
- Observer Highway between Harrison Street and Newark Street
- Park Avenue between Weehawken and 14th Street
- 1st Street between River Street and Bloomfield Street
- Garden Street between 4th Street & Observer Highway
- Patterson Avenue between 1st Street and Monroe Street
- 14th Street from Willow Avenue to the western City boundary

High Crash Intersections

Of the 64 intersections in Hoboken which had a fatal or injury crash between 2014 and 2018, six had ten or more such crashes. These intersections are:

- Marin Boulevard at Observer Highway/ Newark Street
- 6th Street at Park Avenue
- 14th Street at Willow Avenue
- Newark Street at Harrison Street
- Newark Street at Jackson Street
- Paterson Avenue at Harrison Street

Figure 4 illustrates the 27 street segments with three or more crashes per block, and the numerous intersections at which a pedestrianor bicyclist-involved collision occurred over the five-year period.



Systemic Crash Patterns

The crash analysis and the identification of high crash segments and intersections reveal that serious and fatal crashes are concentrated at intersections along Hoboken's primary throughroutes. 70 percent of all crashes occurred at signalized intersections while 24 percent occurred between intersections and only six percent occurred at unsignalized intersections.

Severe crashes were concentrated at the identified high-crash intersections, which are primarily located near entry and exit points at the periphery of Hoboken where wide streets funnel high-speed traffic into the City. With the notable exception of Willow Avenue south of 11th Street, the most dangerous high-crash segments are along busy two-way streets near the entrances and exits to the City. Broadly, the crash analysis reveals that severe crashes occur primarily at intersections and segments with high levels of intermodal conflict and high vehicle speeds.

Equity Analysis

Hoboken is small in area, but traffic violence is particularly concentrated in areas that are home to communities where residents with lower incomes. 32 percent of Hoboken crashes occur in census tracts where 23 percent or more of the households are living in severe poverty, as defined by the American Community Survey.

Impairment

Approximately 9% of the total crashes occurred due to a driver impairment. Impairments consist of alcohol use, drug use, medication use, illness, fatigue, or physical conditions. Out of the impairments, alcohol use (21%) and an unknown physical condition (68%) had the highest crash counts. A high number of driver impaired crashes occurred in the southeast part of the City where a high density of restaurants and bars are located.

Figure 5: Common Crash Causes & Locations





Driver inattention caused 71% of preventable crashes .



A large majority of bicycle and pedestrian crashes occurred in crosswalks at intersections.



Most bicycle crashes occurred on a bicycle facility.



Vehicles hitting parked cars accounted for 30% of all crashes.



Image: City of Hoboken





PEOPLE AT THE CENTER

In January 2019, Mayor Bhalla issued an Executive Order to launch Hoboken's Vision Zero initiative to eliminate all traffic-related injuries and deaths by 2030. At that time Hoboken was in the process of wrapping up the Complete Streets Design and Implementation Plan that now includes a Street Design Guide, an updated complete streets policy and ordinance, and a checklist to assess redevelopment and street reconstruction and maintenance projects' adherence to complete streets principles. Prior to the formal launch of the Vision Zero Action Plan, the City of Hoboken also upgraded 25 intersections with safety features including curb extensions and high visibility crosswalks, and restriped nine miles of bike lanes.

The Executive Order inspired a Task Force comprised of members of Hoboken's municipal government, local politicians, community advocates, and partners in neighboring municipalities. The Task Force met during 2020 to sign the Vision Zero pledge, provide feedback on Vision Zero goals, inform the crash analysis and review the proposed actions. The Task Force offered valuable insights into Hoboken's transportation safety issues and opportunities. Furthermore, they completed the work assigned to them in the Executive Order, including establishing a website and launching a Vision Zero Ambassador program.

Their continued participation is key to the engagement of more community members, and ongoing plan implementation, including the issuance of progress reports. Therefore, the Mayor will issue an updated executive order extending the Task Force beyond 2020.

Vision Zero Planning During COVID-19

This Vision Zero Action Plan process was initiated in late 2019. While the project was first scheduled to be completed in the Autumn of 2020, the onset of the COVID-19 Pandemic in the Spring of 2020 incurred delays in the completion of specific components of the Vision Zero planning process. Most of the public outreach, including the walk and bike audits, were replaced by virtual involvement available thru the project website and survey. The project concluded with a virtual Public Workshop to present the Action Plan. Demonstration events were postponed over several months in accordance with public health directives. One of the two that were designed was conducted on the ground as part of Slow Streets in late Summer, but there were no formal gathering spots for public input.


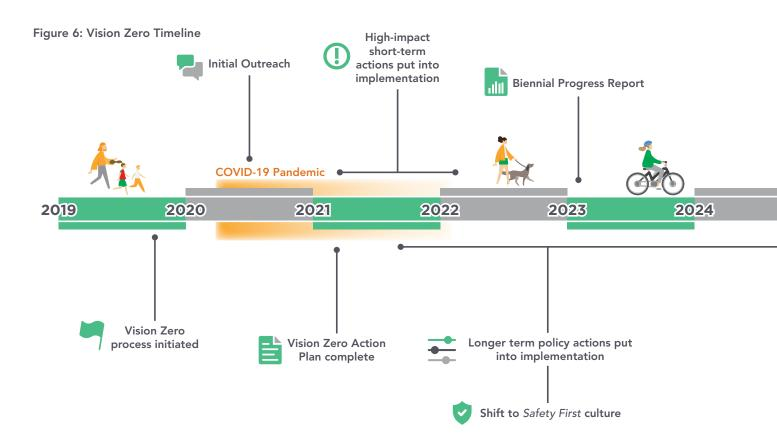


Image: Bike Hoboken

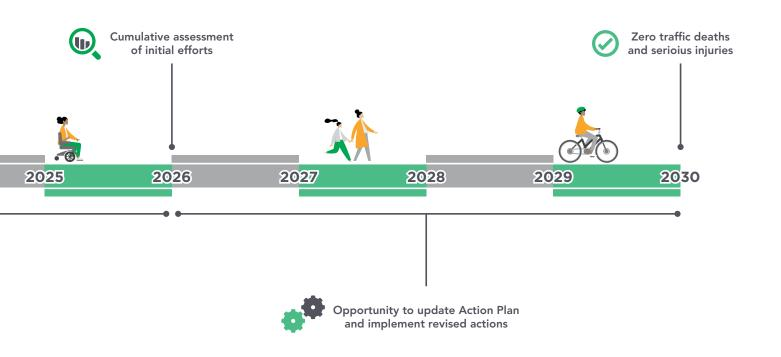


Vision Zero Going Forward

Hoboken has set itself to achieve its Vision Zero goals in the next nine years. The City will begin implementing Vision Zero actions, making policy changes, conducting outreach, and adjusting its infrastructure in 2021, with the goal of eliminating traffic crashes causing injury or death by 2030 (Figure 6). This goal to eliminate all injury-causing crashes, not only those that are severe and fatal, is an ambitious one that exceeds other Vision Zero efforts around the United States.

In the first year, the City will focus on implementing high-impact short-term actions, described in Chapter 6, that will bring about traffic-safety improvements quickly and easily.

The City will also expand its Vision Zero focus by pursuing actions intended to bring about policy and cultural shifts that will make traffic safety a greater priority for all people in Hoboken, including decisionmakers in municipal governance and operations. These actions are described in Appendix B. Budget and investment decisions will gradually be reflected in street infrastructure improvements. Although annual updates on progress will be issued, a hard look at the cumulative results of initial efforts in 2026 will create an opportunity to reflect and revise strategies in an update to this Action Plan.



COMMUNITY PARTICIPATION

The The shift towards an online planning process meant that in-person engagement was largely abandoned in favor of surveys and interactive maps to gather public input. Ultimately public participation in the process was relatively high, with thousands of Hoboken residents providing some form of input. The community was provided with multiple forums to express their desires, concerns, and ideas relating to traffic safety in Hoboken. This outreach process was designed to engage the public to ensure that the Vision Zero Action Plan meaningfully responds to the needs and concerns of Hoboken's residents, workers, and visitors.

Project Communication

Throughout the development of the Vision Zero Action Plan, the project team kept the public informed on events and updates through communication channels that included, but were not limited to, the following elements:



Website

The Vision Zero website provided background information, the Vision Zero pledge, data of the crash analysis, and downloadable community ambassadors and safe route to schools toolkits for engagement. The website also provided links to online surveys and interactive maps that were key components of public outreach.

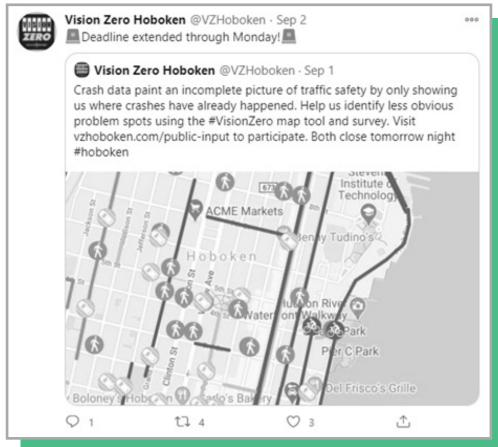




🔼 Email & Social Media Updates

Public notifications related to outreach activities and survey collection, as well as general project updates, were publicized through emails and social media platforms by project staff as well as community partners.

Figure 8: Front Page of the Hoboken Vision Zero Action Plan Website (https://www.vzhoboken.com/)

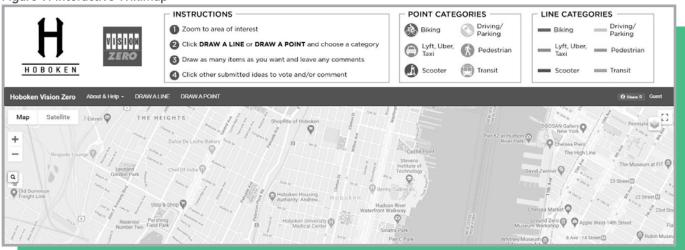


ONLINE ENGAGEMENT

Wikimap

An online WikiMap allowed community members to identify traffic safety concerns as points or lines representing street segments. The WikiMapping project launched in May of 2020, and by the end of September 2020, over 700 people provided thousands of comments for consideration.

Figure 9: Interactive WikiMap



WikiMap input revealed the following recurring themes:

- By far the biggest concern among respondents is aggressive driving/ speeding. This indicates a need for both physical infrastructure to mitigate the effects of, and discourage, speeding. It also indicates a need for programs to reinforce safe speeds.
- Participants expressed interest in protected bike lanes on Washington Street, 5th Street, 9th Street, 11th Street, and 14th Street.
- Speeding and aggressive driving are perceived as particular problems at the entry points to Hoboken in the north and south. Speeding enforcement would be best targeted in these areas.

- Double parking frequently causes visibility issues, putting pedestrians in danger. This indicates a need both for better parking management and enforcement.
- Participants support making local streets slower and intersections safer.
- People believe all-way stops, speed humps, and permanent raised curb extensions will improve safety at intersections.

The WikiMap ultimately reveals that community safety concerns are focused on the same high crash locations identified in the crash analysis. Streets and intersections at the entry points to Hoboken in the north and south feature prominently, as do primary axes such as Washington Street and Willow Avenue.

Figure 10: Concentration of Bicycle-Related Comments

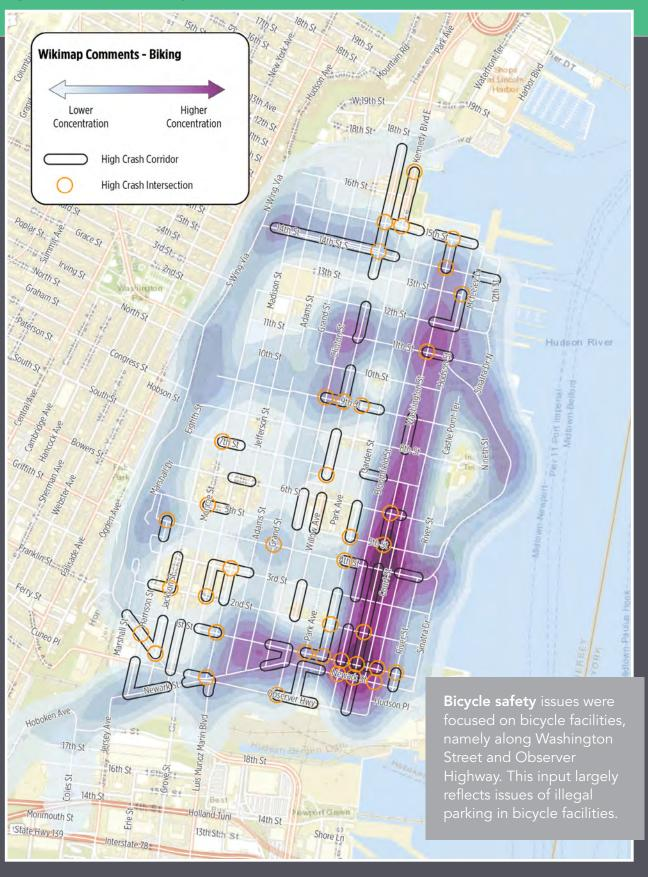
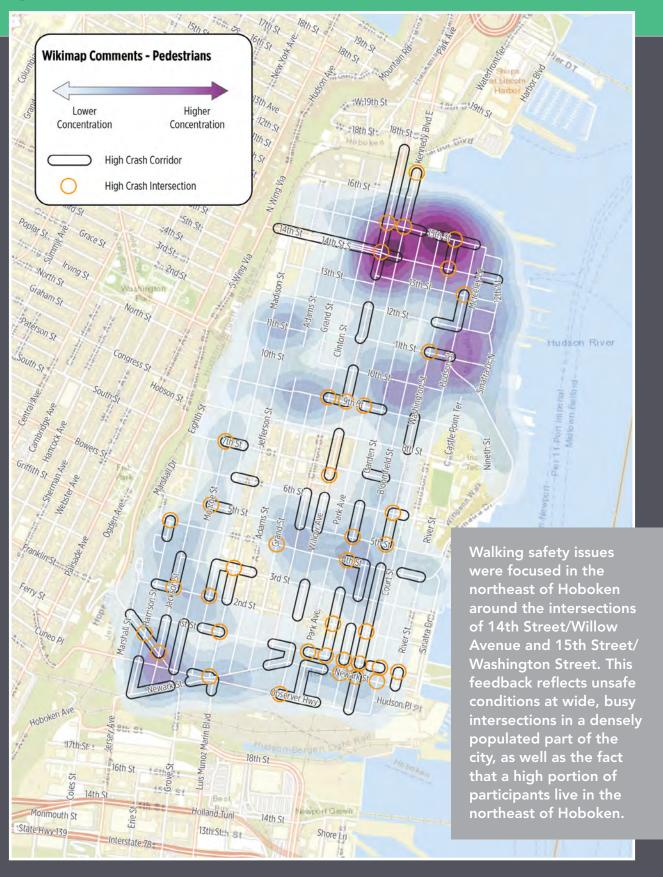


Figure 11: Concentration of Pedestrians-Related Comments



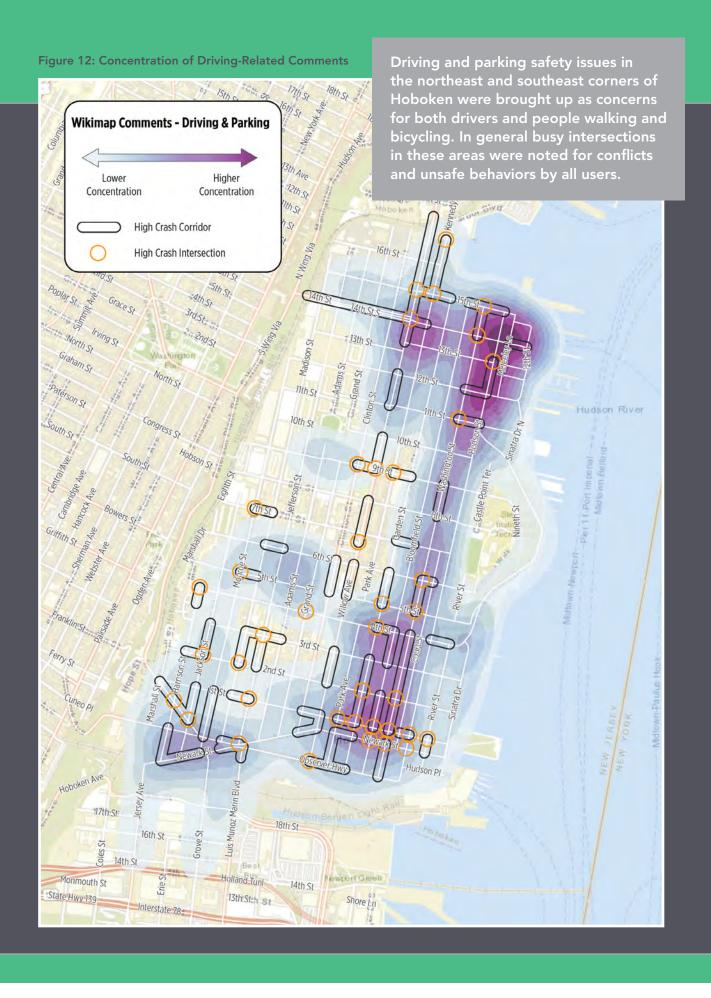


Figure 13: Concentration of Transit-Related Comments

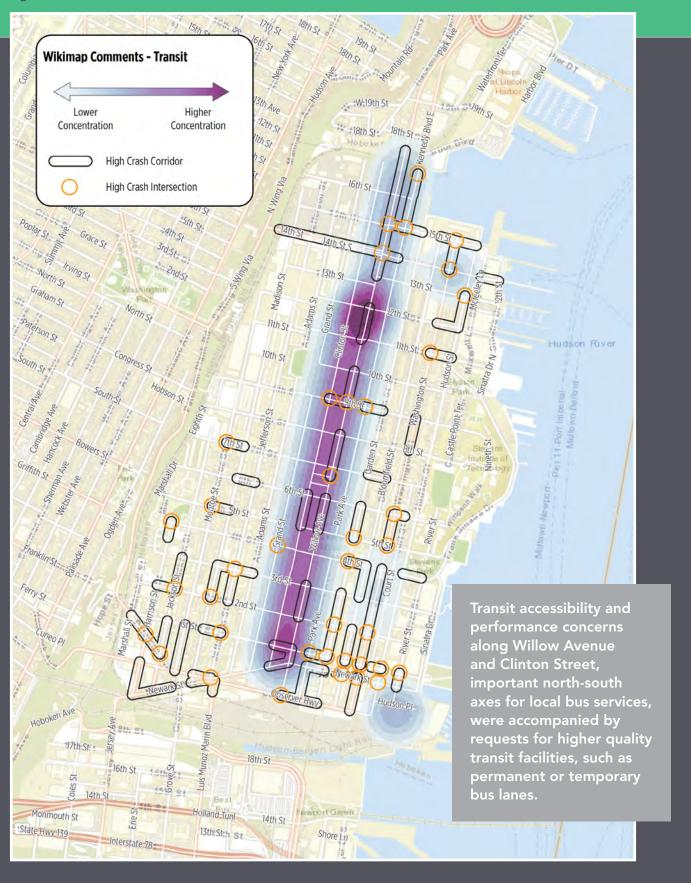
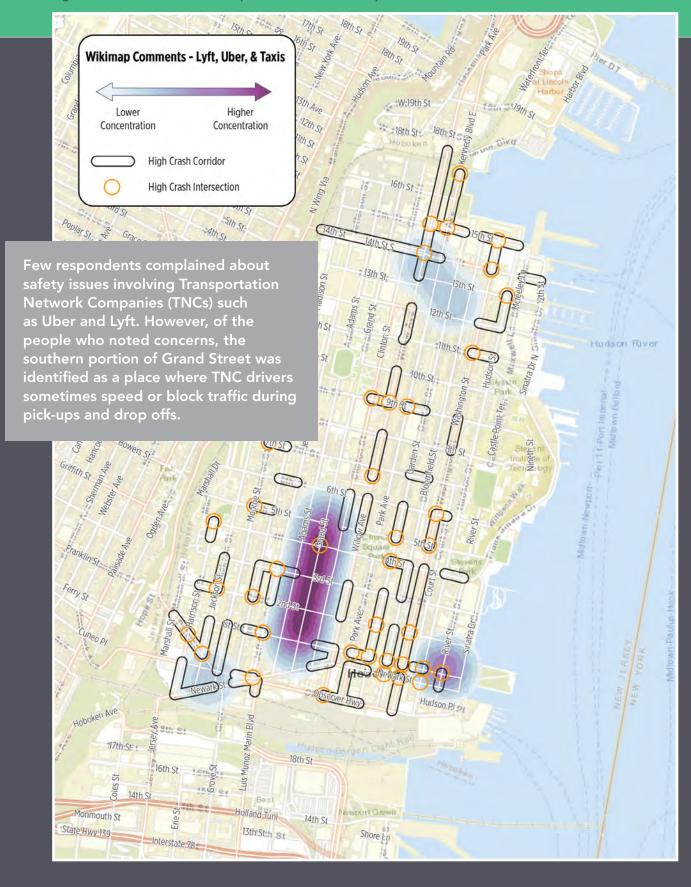


Figure 14: Concentration of Transportation Network Companies (TNCs)-Related Comments



Community Survey

In addition to WikiMap an online survey was distributed via social media to members of the Hoboken community. This survey solicited information on 1,500 participants' travel patterns and allowed them to directly express their traffic safety concerns and recommendations for improving traffic safety. The results of the survey can be viewed in Appendix A and are described below.

The survey also asked participants to respond to four open ended questions about the perceptions of traffic safety issues and opportunities. These questions were:

- How safe do you feel traveling the streets of Hoboken?
- What is your main safety concern on the streets of Hoboken?
- Do you have an idea for improving safety citywide or at particular locations? What is it?
- Do you have any other ideas or comments you would like to tell us about?

Participants submitted hundreds of answers to each of these questions, providing complex insight into the traffic safety issues that matter most to many members of the Hoboken community. Myriad issues were identified, but several trends were discernible.

 Participants frequently requested safer and expanded walking and bicycle infrastructure such as high-visibility crosswalks and protected bike lanes.

100% 90% 80% 70% 60% 50% 40% 30% 20% 10% 0% School Work

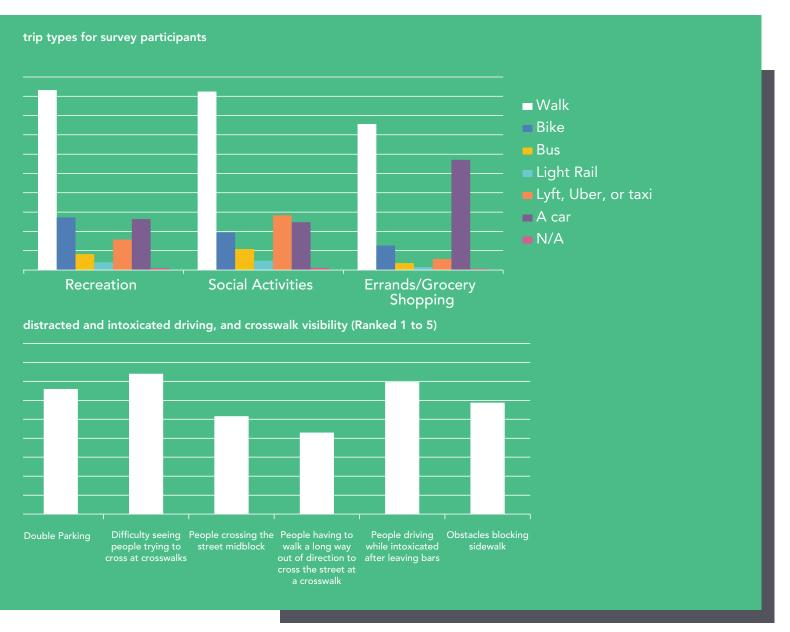
Figure 15: Walking is the primary means of transportation for all

Figure 16: Survey participants' top safety concerns include

4.5
4
3.5
2
1.5
1
0.5
0
Ride-hail cars waiting or picking up in crosswalks watching phone watching phone

Ride-hail cars waiting or otherwise watching phone

- Complaints about parking violations at intersections and in bike lanes were common.
- Participants repeatedly expressed concerns about driver speeding, particularly at intersections, and suggested that more be done through design and enforcement to discourage speeding.
- Participants were passionate, for and against, many of the most pressing transportation issues such as the growth of biking and e-scooters as well as the fair allocation of curbside space.
- Participants' responses reveal a specific need for a comfortable and safe network that provides access to and through major corridors and the city's busiest areas in the northeast and southeast.



Vision Zero Videos

The project team developed a video to introduce the Slow Street concept to the public and shared it via the city website and through social media. The project team also prepared a second video to use as a table setter at public meetings where the Draft Action Plan will be shared with the public.

5th Street **Demonstration Project**

In order to build excitement and support for Vision Zero, and to demonstrate the potential for safer and more comfortable streets, the City of Hoboken organized a demonstration 'Slow Street'. This demonstration project limited vehicular access and speeds along a portion of 5th Street between Willow Avenue and Washington Street using partial barricades and temporary curb extensions to create an environment with more space for people to walk, bike, or simply share public space.

The City's data collection plan was intended to assess its impact and public perception:

- Simple intercept surveys to assess user satisfaction by mode
- Vehicle speeds to assess impact on traffic safety
- Vehicle yield compliance
- Pedestrian and bike activity
- Number and location of knockdown incidents to assess redesign



5th St

5th Street at Park Avenue

Curb Extension Enhancements

Material Requirements: Vertical Delineators: 47 Striping: ~ 300 feet

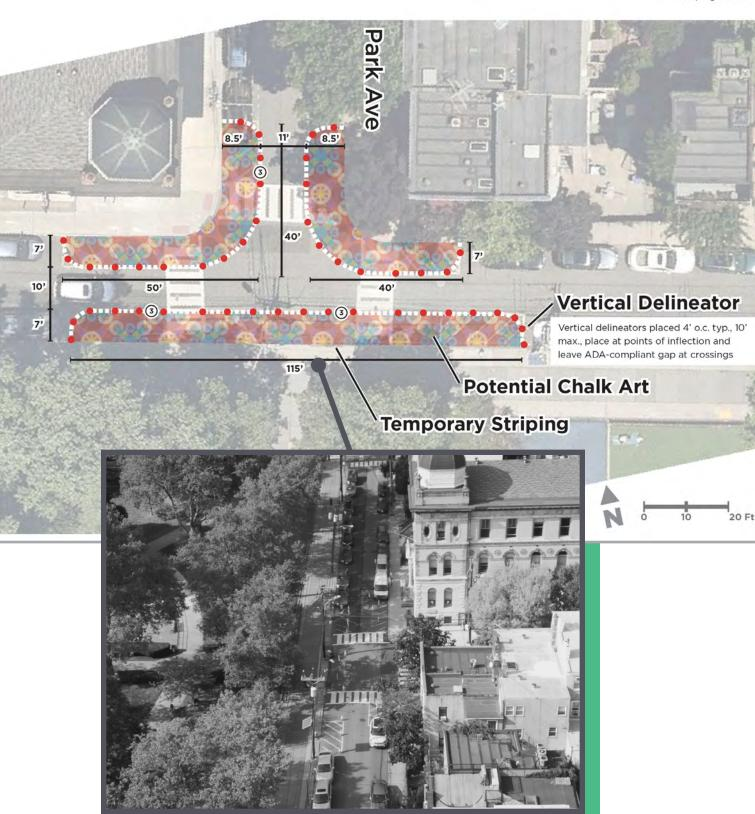


Figure 18: 5th Street Demonstration Project at Bloomfield Street Intersection

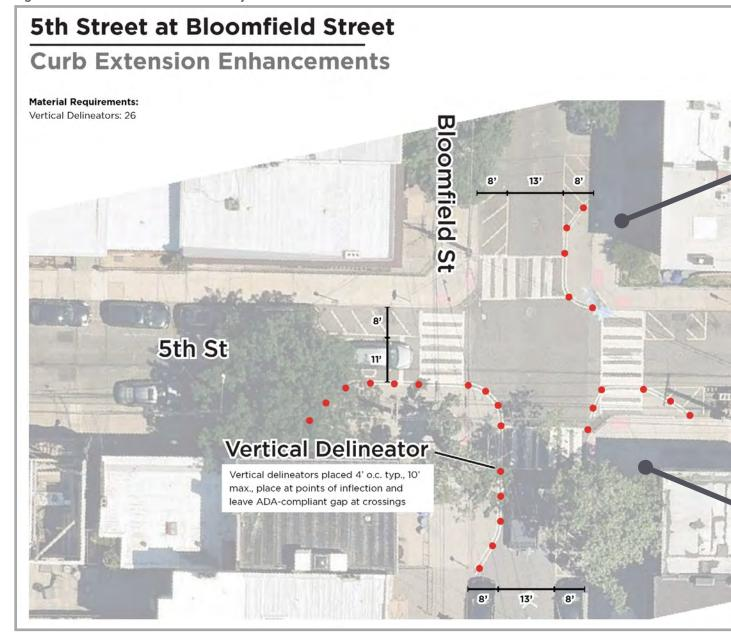




Image: Nelson\Nygaard



Image: Civic Eye Collaborative

8'

11'

8'





ACTION ITEMS

HOW THE REMAINDER OF THE PLAN IS ORGANIZED

The actions proposed for this Vision Zero Action Plan are organized in a safe systems approach to eliminating injury and fatal crashes. The approach is founded on a premise that human life and health are the paramount consideration when designing, maintaining, and using streets.

The principles underpinning a Safe Systems approach acknowledge that people make mistakes on the road that can lead to crashes, but no one should die or be seriously injured because of them. It also acknowledges that people's ability to survive a crash decreases substantially when the impact is from a speed higher than 20 miles per hour. Importantly, safe systems also make explicit that road safety is a shared responsibility among those who design, build, operate, and use the road system. Finally, by strengthening all parts of the road system, if one part fails and a crash occurs, others will provide a safety net of protection.1F

The layers of protection that need to be reinforced in order to prevent people from death or injury include safe streets, safe speeds, safe vehicles, safe behavior, post-crash care, and data driven decisions. The actions in this plan are organized in accordance with those layers.

The following chapters describe the goals, strategies and actions departments within the City will utilize to achieve Vision Zero in partnership with other public agencies, community-based partners, and advocates. The action tables in each chapter include the actions that are anticipated to have high impact, their time frame for delivery, the anticipated party responsible to lead and support the action's completion, and its associated performance metric. Securing resources will be a necessary step to initiate work on actions that are currently unfunded.

How to Read This Chapter

Action Item Safe Speed Goal Reduce driving speeds to lower the frequency and Statements that define what needs to happen and what results need to harm of crashes be achieved in order to produce the vision. Goals are policy-related and propose fundamental actions which Slow speeds using regulatory processes. will result in long-term impacts and benefits. Advance equitable speed violation practices Strategy Engage the public to change behaviors and attitudes towards high-speed driving A plan of action or policy designer to achieve a major or overall aim. Implement infrastructure and policy that reduces driving speeds

#	Action	Timeframe	Lead to Completion	Primary Support	Additional Support	Performance Metric
1	Establish 15 mile- per-hour school zone speed limit.	Within two years	Department of Transportation and Parking	Hoboken City Council		City shall implement time- dependent reduced speed limit zones adjacent to schools within six months of publication of Vision Zero Action Plan.

Key Action

action.

The steps to undertake the plan of



The actions will be completed in a partnership that includes the following organizations:

City of Hoboken

- Mayor's Office
- Hoboken City Council
- Department of Community Development
- Hoboken Engineering Division
- Department of Environmental Services
- Hoboken Fire Department
- Hoboken Police Department
- Department of Transportation & Parking

Partner Agencies

- Hoboken Business Alliance
- Hoboken Board of Education
- Hoboken Housing Authority
- HOPES Cap
- Hudson County Public Health Department
- Hudson County Public Works Department
- New Jersey State Government
- New Jersey Transit
- Jersey City
- Jersey City Medical Centre Trauma Department

Advocacy Organizations

- Bike Hoboken
- Bike JC

Safe Streets

Streets and street features that slow traffic speeds, separate conflicting movements, and provide dedicated spaces for different modes are critical for long term and sustainable crash and trauma reduction. Actions for safe streets prioritize infrastructure improvements and roadway design changes to address acute threats and provide safer walking and bicycling networks.

The City of Hoboken implements street designs that maximize street safety for the most vulnerable roadway users.

- Implement near-term systemic street safety improvements, starting with high-crash locations
- Amend Vision Zero Policies to Advance Vision Zero
- Design & construction capital projects that improve safety across Hoboken
- Ensure that policies and programs governing street design and use prioritize safety for vulnerable road users

Key Actions

Key actions for safer streets center on capital improvements along high crash corridors. Accordingly, the City of Hoboken should update planned capital improvement programs and provide dedicated funding to include Vision Zero projects.

#	Action
SS8	Create dedicated expenditure line within the transportation operating budget for bicycle infrastructure.
5514	Develop policy thresholds to initiate an engineering study for safety with guidance for when to consider specific roadway or intersection modifications.
SS24	Develop a Traffic Calming Master Plan to guide the installation of traffic calming infrastructure. Focus on installing speed-reduction infrastructure along high crash segments where excessive speed is a prominent crash factor.
SS10	Establish a permanent funding source for VZ program and align existing funding sources through joint budget requests.
SS13	Amend the definition of the roadway curbside zone to protect non-vehicular users and describe how the zone may be used to serve non-automotive uses.
\$\$22	Update planned capital improvement program to consider high crash corridors.
SS20	Implement Complete Street Design Guide recommendations for priority intersections, gateway streets, and Special Focus streets.

Timeframe	Lead to Completion	Primary Support	Additional Support	Performance Metric
Immediately	Department of Transportation and Parking	Hoboken City Council		Bicycle infrastructure expenditure line created within City operating budget in 2021.
Immediately	City Engineer's Office	Hoboken Housing Authority		Adopted policy threshold.
Immediately	Department of Transportation and Parking	City Engineer's Office	Hoboken Police Department	Traffic calming plan is programmed for high crash locations within six months of publication of Vision Zero Action Plan.
Within two years	Mayor's Office	Department of Transportation and Parking		Dedicated funding to Vision Zero.
Within two years	Department of Transportation and Parking	Police Department	Department of Community Development	New Policy Adopted.
Within two years	Department of Transportation and Parking	Hudson County		Number of funded projects on the High Injury Network, high crash locations, and in communities of concern using revised prioritization scheme.
Within five years	Department of Transportation and Parking	Hudson County	Hoboken Police Department	City shall provide annual assessments on its progress towards full implementation of the Complete Street Design Guide recommendations.

Safe Speed

High speed driving puts people walking and biking at a greater risk of serious injury or death in the event of a crash. Actions for safe speeds focus on reducing vehicle speeds through policy changes, programs to reinforce slow speeds, and public awareness.

Reduce driving speeds to lower the frequency and harm of crashes.

A.	Slow	speeds	usina	regulatory	processes
	0.0	0 0 0 0.0	0.09		0.00000

- Advance equitable speed violation practices
- Engage the public to change behaviors and attitudes towards high-speed driving
- Implement infrastructure and policy that reduces driving speeds

Key Actions

Key actions that will bring about safer driving speeds across Hoboken involve data collection, policy change, and infrastructural change. The City of Hoboken should, first and foremost, lower its speed limits to reflect safe speed thresholds citywide. It should develop a schedule for proactively collecting speed data annually on high crash corridors to identify locations where prevailing speeds exceed posted speed limits. The City should also implement treatments to slow turning vehicle speeds at high crash intersections including permanent curb extensions, mini traffic circles, and centerline hardening.

#	Action	
SSP6	Develop equitable fine and fee structures for traffic violations.	
SSP3	Lower Citywide Speed Limit to reflect safe speed threshold.	
SSP1	Establish 15 mile-per-hour school zone speed limit.	
SSP7	Establish a diversion program for persons cited for infractions related to walking, bicycling, and distracted driving.	
SSP14	Install speed-reduction infrastructure along high crash segments where excessive speed is a prominent crash factor.	
SSP4	Develop a plan for automated enforcement of speeding and red-light violations across Hoboken, with a focus on high crash areas.	
SSP5	Implement camera-based enforcement plan to ticket drivers who speed (particularly in school zones and busy pedestrian areas), run red lights, and park illegally in bike lanes.	

Timeframe	Lead to Completion	Primary Support	Additional Support	Performance Metric
Immediately	Hoboken Police Department	Hoboken Housing Authority		Adopt a fee structure for violations that does not place undue burden on low income community members.
Immediately	Department of Transportation and Parking	Hoboken City Council		Lower citywide speed limit adopted.
Within two years	Department of Transportation and Parking	Hoboken City Council		City shall implement time-dependent reduced speed limit zones adjacent to schools within six months of publication of Vision Zero Action Plan.
Within two years	Hoboken Police Department			Adoption of diversion program.
Within two years	Department of Transportation and Parking	City Engineer's Office		Conduct before and after prevailing speed data, and continue collecting speed data annually.
Within five years	Hoboken Police Department	Department of Transportation and Parking		Secure municipal, state, and/or national funding for increased camera enforcement.
Within five years	Department of Transportation and Parking	Police Department	New Jersey State Government	Camera enforcement is implemented at 100% of high crash locations.

Safe and Smaller Vehicles

Safe vehicles play an important role in reducing road trauma. Because of emergent technologies, vehicle designs can protect people outside and inside a vehicle by preventing a crash or absorbing some of the crash forces to decrease the risk of death or serious injury for all parties involved. Certain types of vehicles, notably larger vehicles, pose greater safety risks to people walking and biking not only because they are heavier, but also because there are inherent blind spots. Actions for safe vehicles focus on safety features and designs for large vehicles and shared vehicles. In addition, actions for smaller vehicles will be necessary to maintain the high level service quality of fire, waste management, and delivery on streets where protected bikeways and other safety treatments may require operations to take place further from the curb.

Ensure that vehicles on Hoboken's street are as safe as possible for vulnerable road users.

- Regulate vehicles to incorporate safety features that protect vulnerable road users
- Educate vehicle operators on safe vehicle operations around vulnerable road users

Key Actions

Larger vehicles have a bigger impact when they are involved in crashes. Driver training and advanced crash impact reduction technologies for parties outside of the vehicle can reduce the severity of crashes that involve large vehicles. However, the City can also look

#	Action
sv3	Require that all new vehicles added to the City fleet beginning in 2021 have the latest crash reduction technology and safety equipment available.
SV5	Purchase hose extensions and other equipment required to access hydrants on streets where operations will occur farther from the curb.
SV1	Right-size city-owned vehicles by updating vehicle purchasing standards to ensure City phases smaller vehicles with the latest crash reduction and safety technology into its

fleet where possible.

for opportunities to reduce the size of trucks using City streets. With this change, as street designs begin incorporating more infrastructure for people walking and bicycling, it will pose less of a challenge for waste management or fire suppression to turn and access buildings that are further away when the curb lane is not as accessible. While large emergency vehicles are still used in the City, actions should be taken to ensure personnel can safely and easily access equipment needed to conduct operations.

Timeframe	Lead to Completion	Primary Support	Additional Support	Performance Metric
Immediately	Department of Environmental Services	Department of Transportation and Parking	New Jersey Transit	New policy adopted.
Immediately	Fire Department	City Council		Requisitions completed and equipment in place in one year.
Within two years	Department of Environmental Services	Hoboken Fire Department		Updated vehicle purchasing standards.

Safe Behaviors

Safe road users are an important part of a safe road system, especially in the interim as the system is being built. Road users should, to the best of their ability, try to operate within the boundaries set by the road system designers. This can include wearing seatbelts, using helmets, and driving at or below posted speeds. In Hoboken, Vision Zero will be more successful if it is supported and practiced by members of the public who understand the importance of Vision Zero measures and the role they play in ensuring safe streets. Actions for safe people prioritize education, awareness, and training as means to promote acceptance of Vision Zero and adherence to safer behaviors.

Empower Hoboken's people to move safely through the city and to take action in support of Vision Zero.

- A. Expand access to traffic safety education
- B. Use regulatory strategies to reinforce safe behavior
- c. Take action against behaviors and conditions that put people at risk of traffic violence
- Shift the traffic safety culture of Hoboken to emphasize the need to protect vulnerable road users

Key Actions

The key actions that will bring about safer behaviors in Hoboken involve traffic safety education, discouragement of dangerous driving, and a broader shift in the traffic safety culture in the City to prioritize vulnerable road users. Hoboken should focus on

#	Action
SB17	Implement a "Place of Last Drink Survey" to track where DUI offenders last obtained alcohol and analyze data to promote responsible practices in the sale of alcoholic beverages.
SB24	Develop relationships with community based partners and service providers to address contributing factors of crashes.
SB26	Invest in communities of color and experiencing low income first.
SB27	Prioritize road user safety over driver delay in operations and design decisions.
SB28	Continue collaborating with Trauma Centers to encourage both crash victims and medical professionals to share their stories and build awareness of Vision Zero.

developing locally specific road safety campaigns for residents, businesses, students and community organizations. Concurrently, it should strictly enforce against parking in clear zones within 25 feet of crosswalks and in bicycle lanes. Most importantly, the creation of a Vision Zero Coordinator position within City government would be instrumental to coordinating the implementation of this plan and creating and sustaining a citywide traffic safety culture.

Timeframe	Lead to Completion	Primary Support	Additional Support	Performance Metric
Immediately	Hoboken Police Department			Report summarizing the location of last drink in impaired driving crashes.
Immediately	Hoboken Housing Authority			
Immediately	Department of Transportation and Parking	Hoboken Housing Authority		Report on annual investments.
Immediately	Mayor's Office	Department of Transportation and Parking		New Policy
Immediately	Department of Transportation and Parking	Jersey City	Advocacy Community	Number of shared stories promoted through Vision Zero website.

Post-Crash Investigation and Care

Severe crashes may still occur. And when they do, a rapid response by trained medical professionals is the final safety net to increase the probability that victims survive. Not only is on the scene care important, but it is also important to understand the long-term health and economic impacts on victims. After medical care has been provided, comprehensive investigation and communication actions can increase the City's understanding of the underlying causes of crashes at the scene and improve reporting to the public.

Learn from crashes to improve street safety in Hoboken and better care for traffic violence victims.

- Improve City traffic safety policies and measures in response to crashes
- B. Collect and disseminate information on crashes

Key Actions

The key actions that Hoboken can take to better respond to crashes center on improving interagency collection and sharing of data. The City of Hoboken

#	Action
PCI1	Establish an interagency crash response team to review injury and fatal collision locations to identify and implement short term safety enhancements.
PCI3	Establish an interagency rapid response team to coordinate with victim families for services and ensure consistent data collection and sharing.
PCI5	Develop a communications protocol for describing serious and fatal crashes in a timely way.
PCI6	Evaluate current crash response protocol including deployment to scene, reporting and data analysis.
PCI4	Update Fire Department EMT requirements to increase speed of post-crash care.

should establish an interagency crash response team to review severe and fatal crash locations to identify and implement short term safety enhancements, and to coordinate with victim families for services and ensure consistent data collection and sharing.

Timeframe	Lead to Completion	Primary Support	Additional Support	Performance Metric
Immediately	Hoboken Police Department	Department of Transportation and Parking	Hoboken Engineering Division	Crash response coordinator or team shall engage with City departments semiannually to collaborate on post-crash safety recommendations.
Immediately	Hoboken Police Department			Establishment of rapid response team.
Immediately	Mayor's Office	Police Department		New Protocol adopted.
Immediately	Hoboken Police Department	Transportation and Parking		Report Issued in one year.
Immediately	Hoboken Fire Department	City Council		EMT training requirements updated.

Data Driven Decisions

More than ever, data is both available and critical to ensuring the successful implementation of Vision Zero actions. By collecting data on traffic safety issues and frequently reassessing its Vision Zero performance against stated goals, Hoboken can better deliver on its promises to become a safe city for all.

Ensure that data on Vision Zero progress is continually collected and used to improve upon Vision Zero efforts.

- Improve City traffic safety policies and measures in response to crashes
- B. Use data to inform future street safety designs and policies

Key Actions

The key actions pertaining to the integration of data into Hoboken's Vision Zero effort involve the regular collection of traffic safety data, and the development of public-facing displays of that data. Hoboken should focus on using automated speed data collection

#	Action		
DDS1	Regularly conduct speed surveys on high crash corridors to identify locations where prevailing speeds are in excess of 25 miles-per-hour.		
DDS4	Advocate for improved quality in statewide crash reporting to improve the ability to do aggregate crash analyses.		
DDS6	Establish a multi-departmental and multi- agency committee to review crashes on County roads and potential solutions.		
DDS8	Conduct annual road safety audits at high crash locations to identify contributing roadway factors and inform appropriate safety countermeasures.		

technology to assess speeding patterns and should conduct frequent road safety audits. It should present its data and Vision Zero progress through a central repository of Vision Zero data, supplemented by focused informational dashboards. Finally, the City should work with other agencies to lobby the state to update crash report forms to make aggregate crash analysis simpler, including adding fields related to movements preceding collision, party information, and new forms of mobility, such as scooters.

Timeframe	Lead to Completion	Primary Support	Additional Support	Performance Metric
Immediately	Department of Transportation and Parking			Semi-annual report of high speed locations for enforcement.
Immediately	Hoboken Police Department			Changes in crash forms to simplify and improve aggregate crash analysis.
Immediately	Police Department	Hudson County		Quarterly and as needed meetings to review crash reports and develop programs and projects to address them.
Immediately	Department of Transportation and Parking			Number of road safety audits completed.

Data Driven Decisions Continued

#	Action	Timeframe	Lead to Completion
DDS14	Reform staff evaluation methods.	Immediately	Mayor's Office
DDS10	Conduct annual data analysis of Vision Zero progress.	Within two years	Department of Transportation and Parking
DDS 15	Regularly assess crash data, identify crash hot spots, and prioritize improvement areas. Use this information to inform budget appropriations or grant application priorities.	Within two years	Department of Transportation and Parking
DDS16	Create a shared central location for Vision Zero Data to ensure access, consistency in reporting, data analysis and research.	Within two years	Department of Transportation and Parking
DDS20	Create a process to pilot, evaluate, and make permanent innovative traffic safety projects or programs, such as shared space interventions, protected intersections, and others.	Within two years	Department of Transportation and Parking

Primary Support	Additional Support	Performance Metric
		Change job descriptions and evaluation criteria to reflect success in advising projects from a systemic safety lens.
Police Department		City shall continue to use data collection to track progress against desired Vision Zero outcomes annually and shall update the Vision Zero Action Plan in five years.
Hoboken Engineering Division		Number of Capital Improvement Projects with a safety component; funding for safety projects.
Police Department		Develop a collaborative system so Vision Zero team has easy access to 311, trauma and Parking Utility reports.
City Engineer's Office	Hoboken PD	Number of demonstration or pilot projects evaluated; number of demonstration or pilot projects made permanent.



Image: Civic Eye Collaborative



IMPLEMENTATION

This plan sets the compass heading and the course for eliminating injury and fatal crashes in Hoboken. It requires a multi-agency commitment and a shift to a safety culture for residents, staff, and elected officials. Because success in reducing injury crashes may influence other aspects of Hoboken life, the downstream impacts of all decisions should be considered in finalizing the solutions, which may include complementary tactics to improve emergency service provider operations, prevent residential displacement, provide equitable job access, or improve commercial business outcomes.

WHAT KEY CHANGES ARE IMPLICIT IN THIS PLAN?

In pursuing Vision Zero, Hoboken commits to change the way it designs streets and intersections, enforces traffic regulations, and conceptualizes traffic safety. Put simply, the City will place a greater emphasis on traffic safety than it previously has. This will require a paradigm shift in the approach to traffic safety across city government and an update to include traffic safety considerations in all planning, design, operations, and maintenance decisions. To guide this transition to a Vision Zero mindset, many of Hoboken's municipal practices and policies will be amended to incorporate language on traffic safety and the importance of protecting and prioritizing the most vulnerable road users, namely people walking and biking. Over the next five years, Hoboken will advance the following policy updates to become a city that incorporates Vision Zero into all decisions.

Update the Mayor's executive order extending the Task Force term

An update to the Mayor's Executive Order will enable continued Task Force guidance in future years.

Create dedicated Vision Zero staff positions and response teams

By creating a Vision Zero coordinator position and creating and maintaining interagency response teams to respond to crashes, Hoboken will improve its ability to implement Vision Zero actions and learn from crashes when they happen.



66

Pursue lower speed limits

The Hoboken Master Plan Reexamination suggests the adoption of lower speed limits, such as a citywide 20 mph speed limit, as part of a Vision Zero effort. Many of the actions discussed in this Vision Zero Action Plan call for lower speed limits, either in targeted areas such as school zones or citywide via ordinance.

Develop a Vision Zero Capital Project Funding Source and Project List

Use the high and moderate impact actions in Safe Streets and Safe Speeds to estimate an annual budget line item to design and construct key projects over the next nine years.



WHAT POLICY UPDATES WILL RESULT FROM THIS PLAN?

Develop a curb management policy

To better meet the needs of transportation and non-transportation needs of adjacent land-uses, including business and parks. Hoboken will develop a policy that coherently and safely regulates curb usage for a variety of users.

Develop equitable enforcement and fee structures for traffic violations

The City of Hoboken will explore alternative strategies for reinforcing safe speeds and driver decisions and amend its traffic violation fine and fee structures to be less punitive to Hoboken's most disadvantaged residents.

Amend bike lane design guidelines to ensure that future bike lanes are not located between parking and travel lanes

Bike lane design guidelines outlined in the CSDG will need to be updated to recommend only protected bike infrastructure where on street parking exists.



Develop a Future Livability Plan

A Future Livability Plan will prepare infrastructure and safety recommendations for autonomous vehicles and other emerging technologies.

Update the City's Complete Streets policy

The City of Hoboken will ensure that its complete streets policy reflects both the CSDG and Vision Zero goals.



Update the Municipal Code to require pedestrian, bicycle, and transit facilities remain open and accessible in work zones unless extraordinary circumstances make it infeasible

An update to the municipal code in this manner will be needed to protect vulnerable road users during inevitable and frequent construction projects.

Adopt the Hoboken Street Design Guide as the Toolbox for Implementing Vision Zero

Upon amendment, the strategies described in the Hoboken Streets Design Guide should be used as a toolbox to implement the City's Vision Zero Action Plan and improve safety for all users. In most cases, the Hoboken Street Design Guide and Vision Zero Action Plan seamlessly and informally overlap. The City of Hoboken, however, should formally adopt a Complete Street Ordinance associated with the Hoboken Street Design Guide to bolster Vision Zero.

WHAT PARTNERSHIPS WILL INCREASE THE EFFICACY OF THIS PLAN?

Partner with Jersey City to lobby the State legislature and Governor to pass legislation to allow speed cameras in New Jersey

In order to improve enforcement of traffic safety laws by using cameras, the City of Hoboken will work to bring about state-level legislative action permitting it to do so.

Partner with Public Health, Hospital, and Trauma Centers to link crash and health outcome data

Linking post-crash health outcome data with more information about the parties involved will strengthen Vision Zero strategies with evidencebased solutions.

Partner with private entities to ensure safe use of streets

Engaging with the private sector, particularly with businesses that make heavy use of Hoboken streets like delivery firms and transportation network companies (TNCs), will help ensure that companies are collaborative Vision Zero partners who place a high emphasis on street safety in any on-street operations.

Collaboratively pursue local and state regulation to require smaller vehicles for delivery and goods transportation in urban environments.

Working with partner cities and organizations, Hoboken will pursue local and state-level legislative action to require safer, smaller delivery vehicles where appropriate.

Integrate traffic safety education in school curriculums

The City of Hoboken will work with the State Office of Education to make traffic safety education more widespread in schools.

Launch the Community and School Ambassador programs

Hoboken's Vision Zero website includes materials to launch community and school-based outreach to bring increased awareness and participation in preventing future injury crashes.



Image: Civic Eye Collaborative

APPENDICES

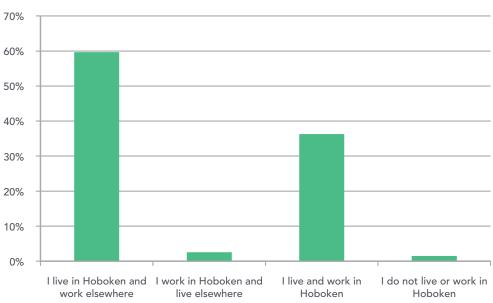
APPENDIX A: COMMUNITY SURVEY RESULTS

APPENDIX B: COMPREHENSIVE ACTION TABLES

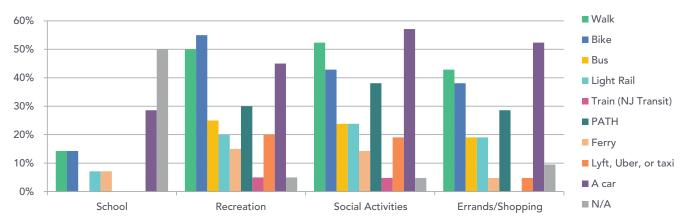
Appendix A: Community Survey Results

An online survey was distributed from July to September 2020 in order to gather input from those working in, living in, and travelling through Hoboken. The survey asked respondents about their travel behaviors, their perceptions of transportation safety, and for their qualitative assessments of the traffic safety issues facing Hoboken. Survey questions, and summaries of responses, are outlined here.

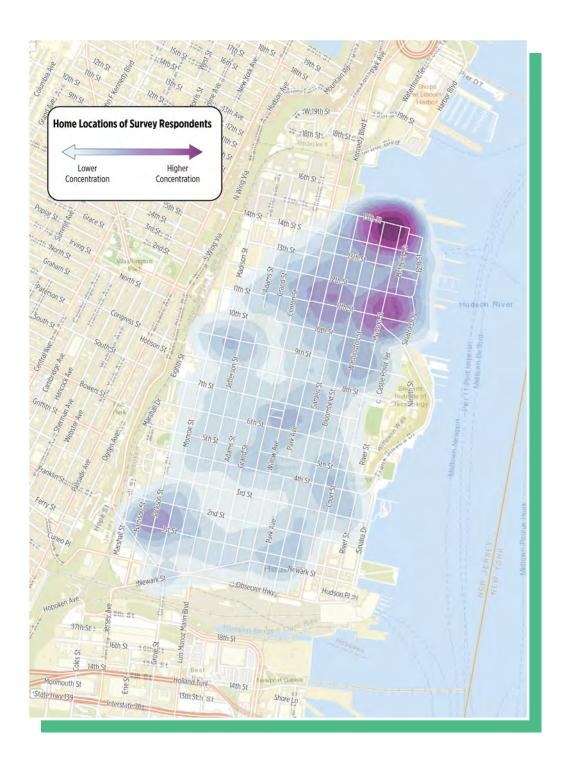
1. Do you live and/or work in Hoboken?



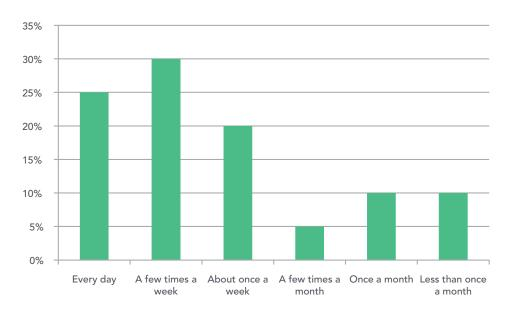
10. Why do you travel to Hoboken and how do you get there? Please tell us how you usually get to destinations within Hoboken such as:



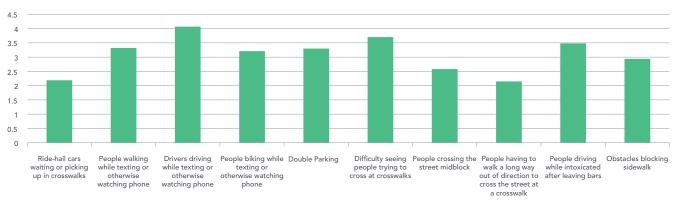
Questions 2 through 9 were used to anonymously ascertain the home and work locations of survey respondents. The map below indicates that survey respondents home locations are particularly concentrated in northeast Hoboken.



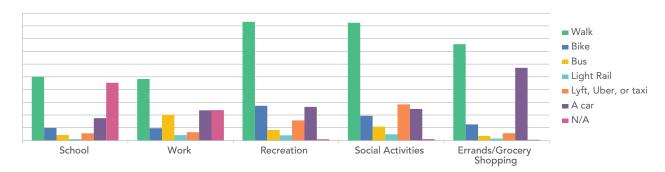
11. How often do you come to Hoboken?



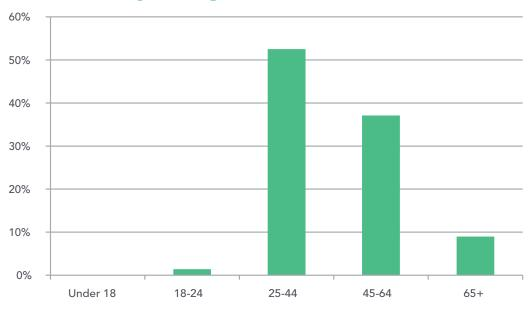
12. Which of the following are a traffic safety concern in Hoboken? (Where 1 is a minor concern and 5 is a major concern).



13. How do you usually get around in Hoboken? Please tell us how you usually get to destinations within Hoboken such as:



14. What is your age?



APPENDIX B COMPREHENSIVE ACTION TABLES

Displayed on following pages.

Referencing & Identifying Actions

Actions can be identified using their Theme and ID. For example, Action #4 in the Safe Streets theme can be referenced as SS-4. Actions are numbered numerically within each theme group such that the numerical count of actions continues to increase even across different strategies within each theme.

Safe Streets



Implement near-term systemic street safety improvements, starting with high-crash locations.

ID	Action	Primary Mode Adressed	Timeframe	Lead to Completion	Primary Support	Additional Support
551	Implement leading pedestrian intervals at all traffic signals in Hoboken	Walking	Within two years	Hoboken Engineering Division	Department of Transportation and Parking	
552	Pilot mini roundabouts as a traffic calming technique	Driving	Immediately	City Engineer's Office	Department of Transportation and Parking	Hudson County, Hoboken Fire Department, Police Department
SS3	Lower Citywide Speed Limit to reflect safe speed threshold	Driving	Within two years	Department of Transportation and Parking	Hoboken City Council	
SS4	Incorporate automatic pedestrian recall into signal timing across Hoboken	Walking	Within two years	Hoboken Engineering Division	Hudson County	Department of Transportation and Parking



Anticipated Impact	Performance Metric	Can be Accomplished with a Reallocation of Current Resources	Can be Accomplished with Existing Grant Programs	Can be Accomplished with Existing Resources	Secured Funding
Moderate	LPIs implemented citywide	Yes	Yes	No	No
Moderate	Mini-roundabout pilot(s) completed within 6 months of Action Plan passage and determination of overall effectiveness, and if appropriate, inclusion in the updated traffic calming toolkit	Yes	No	Yes	No
Moderate	Work with legislators to lower speed limit	Yes	Yes	Yes	No
Low	All pedestrian signals set to be on pedestrian recall by default	Yes	Yes	No	No

B. Amend Vision Zero Policies to Advance Vision Zero

	ID	Action	Primary Mode Adressed	Timeframe	Lead to Completion	Primary Support	Additional Support
	SS5	Prohibit right turns on red citywide	Driving	Immediately	Department of Transportation and Parking	Hudson County	Police Department
	556	Update bicycle masterplan to ensure that future bike lanes are not located between parking and travel lanes, and to include east-west protected bike lanes or slow street treatments along special focus overlays.	Bicycle	Within two years	Department of Transportation and Parking	Hoboken Fire Department	
-	SS7	Reinvest shared mobility revenues into complete streets infrastructure	All	Immediately	Department of Transportation and Parking		
_	558	Create dedicated expenditure line within the transportation operating budget for bicycle infrastructure.	Bicycle	Immediately	Department of Transportation and Parking		
	559	Develop a Future Livability Plan to address curb management, infrastructure, and safety policies to prepare for autonomous vehicles and other emerging technologies	All	within five years	Department of Transportation and Parking		
	5510	Establish a permanent funding source for VZ program and align existing funding sources through joint budget requests	All	Within two years	Mayor's Office	Department of Transportation and Parking	
-	SS 11	Update the City's Complete Streets policy and adopt it by ordinance	All	Immediately	Department of Transportation and Parking		

Anticipated Impact	Performance Metric	Can be Accomplished with a Reallocation of Current Resources	Can be Accomplished with Existing Grant Programs	Can be Accomplished with Existing Resources	Secured Funding
Low	New ordinance prohibiting right turns on red citywide	Yes	No	Yes	Yes
Moderate	City shall ensure that all future bike lanes adhere to NACTO buffered bike lane standards or better.	No - see GF comment	Yes	Yes	No
Moderate	Reported success in using fees to fund projects	Yes	No	No	Yes
High	Bicycle infrastructure expenditure line created within City operating budget in 2021.		No	No	
Moderate			No	No	
High	Dedicated funding to Vision Zero	Yes	Unsure	No	No
Moderate	Complete Streets ordinance adopted	Yes	No	Yes	Yes

ID	Action	Primary Mode Adressed	Timeframe	Lead to Completion	Primary Support	Additional Support
5512	Update the Municipal Code to require pedestrian, bicycle, and transit facilities remain open and accessible in work zones unless extraordinary circumstances make it infeasible	All	Immediately	Department of Transportation and Parking	Mayor's Office	
5513	Amend the definition of the roadway curbside zone to protect non-vehicular users and describe how the zone may be used to serve non-automotive uses	Bicycle, Walking	Within two years	Department of Transportation and Parking	Hoboken Engineering Division	Department of Community Development
SS 14	Develop policy thresholds to initiate an engineering study for safety with guidance for when to consider specific roadway or intersection modifications.	All	Immediately	City Engineer's Office	Department of Transportation and Parking	

Anticipated Impact	Performance Metric	Can be Accomplished with a Reallocation of Current Resources	Can be Accomplished with Existing Grant Programs	Can be Accomplished with Existing Resources	Secured Funding
Moderate	Municipal Code updated to require multimodal facilities remain open in work zones within 2021.		No	Yes	
High	New policy adopted	Yes	Yes	Yes	Yes
High	Adopted policy threshold	Yes	Yes	Yes	Yes

Design & construction capital projects that improve safety across Hoboken

	ID	Action	Primary Mode Adressed	Timeframe	Lead to Completion	Primary Support	Additional Support
	SS15	Expand the definition of and specific traffic calming devices that may be used in school zones	All	Within two years	City Engineer's Office	Hoboken Board of Education	
	SS16	Conduct a lighting and photometric study to determine where enhanced lighting may be needed	Walking	Within five years	Department of Environmental Services	City Engineer's Office	Department of Transportation & Parking
٠	SS 17	Study the feasibility of converting the existing unprotected bike lanes on Washington Street to a two-way protected bikeway on the east side of Washington Street	Bicycle	Within two years	City Engineer's Office	Department of Transportation and Parking	Advocacy Community
	5518	Complete bicycle connections to Jersey City along Marin Blvd / Henderson Street	Bicycle	Within two years	Jersey City	Department of Transportation and Parking	
	SS 19	Prioritize bicycle infrastructure on 15th Street, Frank Sinatra Drive, and the proposed Green Circuit.	Bicycle	Within two years	Department of Transportation and Parking		
	SS20	Implement Complete Street Design Guide recommendations for priority intersections, gateway streets, and Special Focus streets	All	Within five years	Department of Transportation and Parking	Hudson County	Hoboken Police Department
•	5521	Implement permanent curb extensions, all-way stops, or other treatments to slow turning vehicle speeds at high crash intersections.	Driving	Within two years	Department of Transportation and Parking		

Anticipate Impact	d Performance Metric	Can be Accomplished with a Reallocation of Current Resources	Can be Accomplished with Existing Grant Programs	Can be Accomplished with Existing Resources	Secured Funding
Moderate	Adopted School Zone Traffic Calming Toolkit		Yes	No	
Low	Study completed to inform future lighting upgrades	No	Yes	No	No
Moderate	Study determining the feasibility of roadway reconfiguration for Washington Street	No	Yes	No	No
Moderate	Completion of Observer Hwy/ Marin Blvd bicycle connection	Yes	Yes	No	No
Moderate	Advancement of bike projects on these streets	No - see GF comment	Yes	No	No
High	City shall provide annual assessments on its progress towards full implementation of the Complete Street Design Guide recommendations.	Yes	Yes	No	No
Moderate	City shall review and select treatments to address all high crash intersections within one year of publication of Vision Zero Action Plan.		Yes	No	

Ensure that policies and programs governing street design and use prioritize safety for vulnerable road users

ID	Action	Primary Mode Adressed	Timeframe	Lead to Completion	Primary Support	Additional Support
SS22	Update planned capital improvement program to consider high crash corridors	All	Within two years	Department of Transportation and Parking	Hudson County	
SS23	Amend City zoning code to require publicly accessible bicycle parking for mediumand large-scale development projects and public space improvement projects, such as park or plaza redesigns	Bicycle	Within two years	Department of Transportation and Parking	Department of Community Development	Advocacy community
SS24	Update CSDG project and maintenance checklist to include information about crash patterns, proximity to high crash segments and intersections, pedestrianvehicle conflict ratio, bicycle activity, and nearby communities of concern.	All	Immediately	Department of Transportation and Parking	City Engineer's Office	Hoboken Police Department
SS25	Develop a Traffic Calming Master Plan to guide the installation of traffic calming infrastructure. Focus on installing speed- reduction infrastructure along high crash segments where excessive speed is a prominent crash factor.	Driving	Immediately	Department of Transportation and Parking	City Engineer's Office	Hoboken Police Department

Anticipated Impact	Performance Metric	Can be Accomplished with a Reallocation of Current Resources	Can be Accomplished with Existing Grant Programs	Can be Accomplished with Existing Resources	Secured Funding
High	Number of funded projects on the High Injury Network, high crash locations, and in communities of concern using revised prioritization scheme.	Yes	Yes	Yes	Yes
Moderate	Zoning code amended to include bicycle parking requirements	No	No	Yes	
Moderate	Adopted changes	Yes	Yes	Yes	Yes
High	Traffic calming plan is programmed for high crash locations within six months of publication of Vision Zero Action Plan.	Yes	Yes	Yes	No

Safe Speed

A Slow speeds using regulatory processes

ID	Action	Primary Mode Adressed	Timeframe	Lead to Completion	Primary Support	Additional Support
SS26	Develop a Future Livability Plan to address curb management, infrastructure, and safety policies to prepare for autonomous vehicles.	All	within five years	Department of Transportation and Parking		
SS27	Ensure that redevelopment agreements/projects include VZ priorities	All	Immediately	Department of Community Development		

B. Advance equitable speed violation practices

ID	Action	Primary Mode Adressed	Timeframe	Lead to Completion	Primary Support	Additional Support
SS28	Update the Municipal Code to require pedestrian, bicycle, and transit facilities remain open and accessible in work zones unless extraordinary circumstances make it infeasible	All	Immediately	Department of Transportation and Parking	Police Department	
SSP1	Establish 15 mile-per-hour school zone speed limit.	Driving	Within two years	Department of Transportation and Parking	Hoboken City Council	

Anticipated Impact	Performance Metric	Can be Accomplished with a Reallocation of Current Resources	Can be Accomplished with Existing Grant Programs	Can be Accomplished with Existing Resources	Secured Funding
Moderate	Number of policies	No	No	No	No
Low	Number of redevelopment plans containing VZ references	Yes	Yes	Yes	Yes

Anticipated Impact	Performance Metric	Can be Accomplished with a Reallocation of Current Resources	Can be Accomplished with Existing Grant Programs	Can be Accomplished with Existing Resources	Secured Funding
Moderate	City code updated	Yes	No	Yes	Yes
High	City shall implement time- dependent reduced speed limit zones adjacent to schools within six months of publication of Vision Zero Action Plan	Yes	Yes	Yes	Yes

ID	Action	Primary Mode Adressed	Timeframe	Lead to Completion	Primary Support	Additional Support
SSP2	Require speed throttling for shared e-scooters in areas that conflict with high pedestrian demand	Scooter	Immediately	Department of Transportation and Parking	Hoboken Police Department	
SSP3	Lower Citywide Speed Limit to reflect safe speed threshold	Driving	Within two years	Department of Transportation and Parking	Hoboken City Council	
SSP4	Develop a plan for automated enforcement of speeding and red-light violations across Hoboken, with a focus on high crash areas.	Walking	within five years	Hoboken Police Department	Department of Transportation and Parking	
SSP5	Implement camera-based enforcement plan to ticket drivers who speed (particularly in school zones and busy pedestrian areas), run red lights, and park illegally in bike lanes.	Driving	within five years	Department of Transportation and Parking	Police Department	New Jersey State Government, Advocacy Community

Engage the public to change behaviors and attitudes towards high-speed driving

ID	Action	Primary Mode Adressed	Timeframe	Lead to Completion	Primary Support	Additional Support
SSP6	Develop equitable fine and fee structures for traffic violations	All	Immediately	Hoboken Police Department	Hoboken Housing Authority	
SSP7	Establish a diversion program for persons cited for infractions related to walking, bicycling, and distracted driving.	All	Within two years	Hoboken Police Department		

Anticipated Impact	Performance Metric	Can be Accomplished with a Reallocation of Current Resources	Can be Accomplished with Existing Grant Programs	Can be Accomplished with Existing Resources	Secured Funding
Moderate	Implementation, when City is managing a shared e-scooter program	No	No	Yes	No
Moderate	Work with legislators to lower speed limit	Yes	Yes	Yes	No
High	Secure municipal, state, and/ or national funding for increased camera enforcement.	No	No	No	No
High	Camera enforcement is implemented at 100% of high crash locations.	No	No	No	No

Anticipated Impact	Performance Metric	Can be Accomplished with a Reallocation of Current Resources	Can be Accomplished with Existing Grant Programs	Can be Accomplished with Existing Resources	Secured Funding
High	Adopt a fee structure for violations that does not place undue burden on low income community members		No	Yes	Yes
High	Adoption of diversion program		No	Yes	Yes

ID	Action	Primary Mode Adressed	Timeframe	Lead to Completion	Primary Support	Additional Support
SSP8	Partner with Jersey City (and other stakeholders) to lobby the State legislature and Governor to pass legislation to allow speed cameras in New Jersey	Driving	within five years	Mayor's Office	New Jersey State Government	Advocacy Community

Implement infrastructure and policy that reduces driving speeds

ID	Action	Primary Mode Adressed	Timeframe	Lead to Completion	Primary Support	Additional Support
SSP9	Develop advertising campaign targeted at eliminating behaviors that cause crashes.	All	Within two years	Mayor's Office	Department of Transportation and Parking	Jersey City
SSP10	Implement a safe speed educational campaign using speed cameras	All	Within two years	Hoboken Police Department	Department of Transportation and Parking	
SSP11	Develop "20 is Plenty" campaign	All	Immediately	Department of Transportation and Parking	Hoboken Police Department	

Anticipated Impact	Performance Metric	Can be Accomplished with a Reallocation of Current Resources	Can be Accomplished with Existing Grant Programs	Can be Accomplished with Existing Resources	Secured Funding
High	Legalization of automatic speed and red light enforcement	No	No	No	No

Anticipated Impact	Performance Metric	Can be Accomplished with a Reallocation of Current Resources	Can be Accomplished with Existing Grant Programs	Can be Accomplished with Existing Resources	Secured Funding
	Number of community generated solutions for personal and traffic safety concerns, including distracted and impaired driving.	No	No	No	No
Moderate	Database of license plates that have exceeded posted speed limit; independent of speed and red light enforcement	Yes	Yes	Yes	Yes
Moderate	Widespread dissemination of '20 is Plenty' campaign material via signage and social media posts. Survey of community awareness of campaign.	Yes	Yes	Yes	Yes

Safe and Smaller Vehicles

Regulate vehicles to incorporate safety features that protect vulnerable road users

ID	Action	Primary Mode Adressed	Timeframe	Lead to Completion	Primary Support	Additional Support
SSP12	Create artist in residence program to integrate art into Vision Zero outreach and projects.	All	Immediately	Department of Transportation and Parking	Mayor's Office	Department of Environmental Services
SSP13	Expand Families for Safe Streets into Hoboken	All	Within two years	Mayor's Office	Jersey City	
SSP14	Install speed-reduction infrastructure along high crash segments where excessive speed is a prominent crash factor	Driving	Within two years	Department of Transportation and Parking	City Engineer's Office	
SSP15	Construct long term "Slow Street" zones where bicycle and pedestrian use is prioritized over vehicular throughput.	Bicycle	Within two years	Department of Transportation and Parking	Hoboken City Council	
SSP16	Pilot a 24/7 Slow Streets Program in 2021	Bicycle	Immediately	Department of Transportation and Parking	City Engineer's Office	Hudson County, Hoboken Fire Department, Police Department
SV1	Right-size city-owned vehicles by updating vehicle purchasing standards to ensure City phases smaller vehicles with the latest crash reduction and safety technology into its fleet where possible.	Driving	Within two years	Department of Environmental Services	Hoboken Fire Department	•

	Anticipated Impact	Performance Metric	Can be Accomplished with a Reallocation of Current Resources	Can be Accomplished with Existing Grant Programs	Can be Accomplished with Existing Resources	Secured Funding
Ν	Moderate	Number of art installations	Yes	Yes	Yes	No
L	.ow	Group created	Yes	Yes	Yes	Yes
F	High			Yes	No	
N	Moderate	Active transportation priority zones designated.		Yes	Yes	
F	High	Slow Streets Program pilot results and analysis report	Yes	No	No	No
ŀ	High	Updated vehicle purchasing standards	Yes	Yes	Yes	Yes

B Educate vehicle operators on safe vehicle operations around vulnerable road users

	ID	Action	Primary Mode Adressed	Timeframe	Lead to Completion	Primary Support	Additional Support
	SV2	Collaboratively pursue local and state regulation to require smaller vehicles for delivery and goods transportation in urban environments.	All	Immediately	Department of Transportation and Parking	Jersey City	
	SV3	Require that all new vehicles added to the City fleet beginning in 2021 have the latest crash reduction technology and safety equipment available	Driving	Immediately	Department of Environmental Services	Department of Transportation and Parking	New Jersey Transit
•	SV4	Develop a truck route plan	Driving	within five years	City Engineer's Office	Department of Transportation and Parking	

Anticipated Impact	Performance Metric	Can be Accomplished with a Reallocation of Current Resources	Can be Accomplished with Existing Grant Programs	Can be Accomplished with Existing Resources	Secured Funding
Moderate	Build a coalition of New Jersey municipalities supportive of vehicle right-sizing regulations.	Yes	Yes	Yes	Yes
High	New policy adopted	Yes	Yes	Yes	Yes
Low	Truck route plan developed	Yes	Yes	No	

Safe Behavior

A Expand access to traffic safety education

	ID	Action	Primary Mode Adressed	Timeframe	Lead to Completion	Primary Support	Additional Support
	SV5	Purchase hose extensions and other equipment required to access hydrants on streets where operations will occur farther from the curb	All	Immediately	Fire Department	City Council	
	SV6	Require specialized driver safety training for anyone authorized to drive City of Hoboken fleet vehicles or for- hire drivers	Driving	Immediately	Police Department	Department of Transportation and Parking	
	SV7	Require scooter and bike share providers to develop safety and encouragement campaign aimed at their users, with paid promotions via community based organizations	Scooter	Immediately	Department of Transportation and Parking	Hoboken Housing Authority	Advocacy Community
	SV8	Enforce existing regulations that require micromobility companies to implement inapp tutorials and messaging for safe scooter riding.	Scooter	Immediately	Department of Transportation and Parking	Police Department	
	SB1	Plan and organize safe bicycle training programs for the general public.	Bicycle	Medium term	Police Department	Department of Transportation and Parking	Bike Hoboken
	SB2	Develop and deliver mandatory second grade safe bicycle training programs in schools.	Bicycle	Within two years	Hoboken Board of Education		Bike Hoboken
_	SB3	Conduct traffic safety outreach through media and events.	All	Within two years	Hudson County Public Health Department	Department of Transportation and Parking	

Anticipated Impact	Performance Metric	Can be Accomplished with a Reallocation of Current Resources	Can be Accomplished with Existing Grant Programs	Can be Accomplished with Existing Resources	Secured Funding
High	Requisitions completed and equipment in place				
Moderate	Completion of Safety Education campaign materials with distribution plan and enacting policy		Yes	Yes	
Moderate	Updated scooter regulations	Yes	Yes	Yes	Yes
Moderate	Annual report on compliance from micro-mobility providers		No	Yes	
Moderate	City shall provide at least two bicycle training programs to the general public per year.		Yes	No	
Moderate	Hoboken schools shall conduct at least one bicycle training program per year.		Yes	No	_
Moderate	Vision Zero Coordinator shall regularly distribute outreach material and shall organize at least two Vision Zero events per year.	No	Yes	No	Yes

B Use regulatory strategies to reinforce safe behavior

ID	Action	Primary Mode Adressed	Timeframe	Lead to Completion	Primary Support	Additional Support
SB4	Develop and strengthen Safe Routes to School programs.	All	within five years	Hoboken Board of Education	Department of Transportation and Parking	Bike Hoboken
SB5	Develop an educational campaign directed at residents, businesses, students, and community organizations about road user safety and empathy	All	Within two years	Department of Transportation and Parking	Police Department	Bike Hoboken
SB6	Work with the State Office of Education to integrate traffic safety education in school curriculums.	All	Within two years	Hoboken Board of Education	Police Department	
SB7	Institute a street safety awareness campaign during the fall when crash rates increase as the daylight decreases	All	Immediately	Department of Transportation and Parking	Bike JC	Hudson County
SB8	Develop videos that describe the benefits of new street design elements	All	Immediately	Department of Transportation and Parking	Bike Hoboken	Jersey City
SB9	Revoke parking permit privileges for one year if a permit holder receives multiple citations for unsafe driving behavior	Driving	Within two years	Department of Transportation and Parking	Police Department	Mayor's Office

Anticipated Impact	Performance Metric	Can be Accomplished with a Reallocation of Current Resources	Can be Accomplished with Existing Grant Programs	Can be Accomplished with Existing Resources	Secured Funding
Moderate	Schools shall begin monitoring proportion of students walking or biking to school and shall publish progress in increasing this share over time.	Yes	Yes	Yes	Yes
Moderate	Number of safety campaigns delivered; % residents indicating awarenss of and empathy for vulnerable road users	Yes	Yes	No	Yes
Moderate	Number and efficacy of traffic safety education programs		Yes	No	
Low	Educational campaign	Yes	Yes	Yes	Yes
Moderate	Number of videos produced, number of views	No	No	No	No
Moderate	Number of parking permit revocations	Yes	Yes	No	No

Take action against behaviors and conditions that put people at risk of traffic violence

ID	Action	Primary Mode Adressed	Timeframe	Lead to Completion	Primary Support	Additional Support
SB10	Strictly enforce parking in clear zones within 25' of crosswalks and repurpose corners to prevent illegal parking and loading	Driving	Immediately	Department of Transportation and Parking	Police Department	
SB11	Strictly enforce illegal parking in bicycle lanes	Driving	Immediately	Department of Transportation and Parking	Police Department	
SB12	Pass an ordinance requiring a safe passing distance	Bicycle	Within two years	Hoboken Police Department	Department of Transportation and Parking	Advocacy Community
SB 13	Implement parking and loading zone restrictions within school zones to reduce vehicle conflicts near school entrances.	Driving	Immediately	Department of Transportation and Parking	Police Department	Hoboken Schools
SB 14	Increase fines for violations related to safety issues (e.g. obstructing visibility at crosswalks)	Driving	Within two years	Department of Transportation and Parking	Police Department	
SB15	Promote policy and systems change to prevent impaired and distracted driving	Driving	Immediately	Department of Community Development		
SB16	Distribute evidence-based publications, resources, and data to residents regarding the dangers of impaired and distracted driving.	Driving	Immediately	Hudson County Public Health Department	Police Department	

Anticipated Impact	Performance Metric	Can be Accomplished with a Reallocation of Current Resources	Can be Accomplished with Existing Grant Programs	Can be Accomplished with Existing Resources	Secured Funding
Moderate	Number of citations for parking in clear zones within 25' of crosswalks	Yes	No	Yes	Yes
Moderate	Number of citations for parking in bicycle lanes	Yes	No	Yes	Yes
Moderate	Safe Passing Ordinance Adopted	Yes	No	No	No
Moderate	Parking restrictions implemented at all school entrances where practicable.	Yes	Yes	Yes	Yes
Moderate	New fee schedule adopted	Yes	Yes	Yes	Yes
Moderate			Yes	No	
Moderate	New campaign developed		Yes	Yes	

Shift the traffic safety culture of Hoboken to emphasize the need to protect vulnerable road users

ID	Action	Primary Mode Adressed	Timeframe	Lead to Completion	Primary Support	Additional Support
SB17	Implement a "Place of Last Drink Survey" to track where DUI offenders last obtained alcohol and analyze data to promote responsible practices in the sale of alcoholic beverages.	Driving	Immediately	Hoboken Police Department		
SB18	Prioritize snow removal on sidewalks and in bike lanes.	All	Immediately	Department of Environmental Services		
SB19	Work with the City Council and Police Department to implement measures to reduce parking in bike lanes, crosswalks, and double parking.	Driving	Immediately	Department of Transportation and Parking	Hoboken City Council	
SB20	Utilize rotating pedestrian decoy operations through the city to improve compliance rates of drivers stopping for pedestrians in crosswalks	Walking	Immediately	Hoboken Police Department		
SB21	Study the feasibility of implementing a program to crowdsource the enforcement of parking violations that impact public safety.	Driving	Immediately	Department of Transportation and Parking		
SB22	Establish a Vision Zero Coordinator position within City government	All	Within two years	Mayor's Office		
SB23	Prioritize communities of concern in identifying traffic safety issues and advancing safety projects and policies.	All	Immediately	Department of Transportation and Parking	Department of Environmental Services	

Anticipated Impact	Performance Metric	Can be Accomplished with a Reallocation of Current Resources	Can be Accomplished with Existing Grant Programs	Can be Accomplished with Existing Resources	Secured Funding
High	Report summarizing the location of last drink in imparied driving crashes		No	Yes	
Moderate	New policy prioritizing snow removal for vulnerable users		Yes	No	
Moderate	City shall conduct current measures of hourly parking violations in bike lanes around Hoboken. It shall achieve an 80% reduction in violations over the course of one year through outreach and ticketing enforcement.		No	Yes	
Low	Number of pedestrian decoy operations performed annually		Yes	Yes	
Low			No	No	
	Position created.		No	No	
Moderate	Produce engagement summary for all safety projects that assess involvement of communities of concern in the project.	Yes	Yes	Yes	Yes

Post-Crash Investigation & Care

⚠ Improve City traffic safety policies and measures in response to crashes

	ID	Action	Primary Mode Adressed	Timeframe	Lead to Completion	Primary Support	Additional Support
	SB24	Develop relationships with community based partners and service providers to address contributing factors of crashes	All	Immediately	Hoboken Housing Authority		
	SB25	Develop a curb management policy to better balance transportation use with non-transportation needs of adjacent land-uses such as businesses and parks.	All	Within two years	Department of Transportation and Parking	Department of Environmental Services	
_	SB26	Invest in communities of color and experiencing low income first	All	Immediately	Department of Transportation and Parking	Hoboken Housing Authority	

B Collect and disseminate information on crashes

ID	Action	Primary Mode Adressed	Timeframe	Lead to Completion	Primary Support	Additional Support
SB27	Prioritize road user safety over driver delay in operations and design decisions	All	Immediately	Mayor's Office	Department of Transportation and Parking	

Anticipated Impact	Performance Metric	Can be Accomplished with a Reallocation of Current Resources	Can be Accomplished with Existing Grant Programs	Can be Accomplished with Existing Resources	Secured Funding
High			No	No	
Moderate	Adopted curb management program that designates priorities for loading, parking, and social purposes, including TNC pick up and drop off and restaurant/parklet use;provide annual report on curb utilization	No	Yes	No	Yes
High	Report on annual investments.	Yes	Yes	Yes	Yes

Anticipated Impact	Performance Metric	Can be Accomplished with a Reallocation of Current Resources	Can be Accomplished with Existing Grant Programs	Can be Accomplished with Existing Resources	Secured Funding
High	New Policy	Yes	Yes	Yes	Yes

Data Driven Solutions

⚠ Improve City traffic safety policies and measures in response to crashes

ID	Action	Primary Mode Adressed	Timeframe	Lead to Completion	Primary Support	Additional Support
SB28	Continue collaborating with Trauma Centers to encourage both crash victims and medical professionals to share their stories and build awareness of Vision Zero.	All	Immediately	Department of Transportation and Parking	Jersey City	Advocacy Community
\$B29	Integrate Vision Zero pledge into approval process for parking permits	Driving	Immediately	Department of Transportation and Parking		

B Use data to inform future street safety designs and policies

	ID	Action	Primary Mode Adressed	Timeframe	Lead to Completion	Primary Support	Additional Support
P	CI 1	Establish an interagency crash response team to review injury and fatal collision locations to identify and implement short term safety enhancements	All	Immediately	Hoboken Police Department	Department of Transportation and Parking	Hoboken Engineering Division
P	CI2	Advance Vision Zero data linkages with health authorities.	All	Within two years	Hudson County Public Health Department	Police Department	

Anticipated Impact	Performance Metric	Can be Accomplished with a Reallocation of Current Resources	Can be Accomplished with Existing Grant Programs	Can be Accomplished with Existing Resources	Secured Funding
High	Number of shared stories promoted through Vision Zero website	Yes	Yes	No	No
Low	Parking permit approval process updated		Yes	Yes	Yes

Anticipated Impact	Performance Metric	Can be Accomplished with a Reallocation of Current Resources	Can be Accomplished with Existing Grant Programs	Can be Accomplished with Existing Resources	Secured Funding
High	Crash response coordinator or team shall engage with City departments semiannually to collaborate on post-crash safety recommendations.	Yes	Yes	Yes	Yes
Moderate	Vision Zero Coordinator shall have a process for data collection and sharing with health authorities within one year of publication of Vision Zero Action Plan.		Yes	Yes	

Action	Primary Mode Adressed	Timeframe	Lead to Completion	Primary Support	Additional Support
Establish an interagency rapid response team to coordinate with victim families for servcies and ensure consistent data collection and sharing.	All	Immediately	Hoboken Police Department	Transportation and Parking	
Update Fire Department EMT requirements to increase speed of post-crash care	All	Within two years	Hoboken Fire Department	City Council	
Develop a communications protocol for describing serious and fatal collisions in timely way	All	Immediately	Mayor's Office	Police Department	
Evaluate current crash response protocol including deployment to scene, reporting and data analysis	All	Immediately	Hoboken Police Department	Transportation and Parking	
	Establish an interagency rapid response team to coordinate with victim families for servcies and ensure consistent data collection and sharing. Update Fire Department EMT requirements to increase speed of post-crash care Develop a communications protocol for describing serious and fatal collisions in timely way Evaluate current crash response protocol including deployment to scene,	Establish an interagency rapid response team to coordinate with victim families for servcies and ensure consistent data collection and sharing. Update Fire Department EMT requirements to increase speed of post-crash care Develop a communications protocol for describing serious and fatal collisions in timely way Evaluate current crash response protocol including deployment to scene, All	Establish an interagency rapid response team to coordinate with victim families for servcies and ensure consistent data collection and sharing. Update Fire Department EMT requirements to increase speed of post-crash care Develop a communications protocol for describing serious and fatal collisions in timely way Evaluate current crash response protocol including deployment to scene, Immediately All Immediately	Establish an interagency rapid response team to coordinate with victim families for servcies and ensure consistent data collection and sharing. Update Fire Department EMT requirements to increase speed of post-crash care Develop a communications protocol for describing serious and fatal collisions in timely way Evaluate current crash response protocol including deployment to scene, Mode Adressed Timeframe Completion Hoboken Police Department Within two years Hoboken Fire Department Mayor's Office	Establish an interagency rapid response team to coordinate with victim families for servcies and ensure consistent data collection and sharing. Update Fire Department EMT requirements to increase speed of post-crash care Develop a communications protocol for describing serious and fatal collisions in timely way Evaluate current crash response protocol including deployment to scene, All Immediately Completion Immediately Hoboken Police Department Within two years Within two years City Council Primary Support Transportation and Parking Transportation and Parking

Anticipate Impact	d Performance Metric	Can be Accomplished with a Reallocation of Current Resources	Can be Accomplished with Existing Grant Programs	Can be Accomplished with Existing Resources	Secured Funding
High	Establishement of rapid response team		Yes	Yes	
High	EMT training requirements updated		Yes	Yes	
High	Mayor's office adopts a communications protocol		No	Yes	
Hlgh	Report on efficacy of current crash response protocol		No	Yes	

Expand public access to data on Vision Zero trends and progress

ID	Action	Primary Mode Adressed	Timeframe	Lead to Completion	Primary Support	Additional Support
DDS1	Regularly conduct speed surveys on high crash corridors to identify locations where prevailing speeds are in excess of 25 miles-perhour.	Driving	Immediately	Hoboken Police Department	Department of Transportation and Parking	
DDS2	Use automated speed data collection technology to assess speeding patterns.	Driving	Within two years	Hoboken Police Department		
DDS3	Report on speed and crash trends at high crash locations before and after major infrastructure projects.	All	within five years	Hoboken Engineering Division	Hudson County	
DDS4	Advocate for improved quality in statewide crash reporting to improve the ability to do aggregate crash analyses	All	Immediately	Hoboken Police Department		
DDS5	Use crash data to inform capital project design.	All	Immediately	Department of Transportation and Parking	Hudson County	
DDS6	Establish a multi- departmental and multi- agency committee to review crashes on County roads and potential solutions	All	Immediately	Police Department	Hudson County	
DDS7	Require MDS feeds from shared mobility operators to support infrastructure planning and complete street improvements	Bicycle	Immediately	Department of Transportation and Parking		

Anticipated Impact	Performance Metric	Can be Accomplished with a Reallocation of Current Resources	Can be Accomplished with Existing Grant Programs	Can be Accomplished with Existing Resources	Secured Funding
High	Semi-annual report of high-speed locations for enforcement	Yes	Yes	Yes	Yes
Moderate	Report speeding patterns publicly on Vision Zero website.	No	No	No	No
Moderate	Present safety report which synthesizes the detailed crash reports and recommends crash modification treatments for those locations.	Yes	Yes	Yes	No
High	Changes in crash forms to simplify and improve aggregate crash analysis.		No	Yes	
Moderate	Annual safety report.		Yes	No	
High	Quarterly and as needed meetings to review crash reports and develop programs and projects to address them		No	Yes	
Moderate	Reported success in using micromobility data to inform projects	Yes	Yes	Yes	Yes

ID	Action	Primary Mode Adressed	Timeframe	Lead to Completion	Primary Support	Additional Support
DDS8	Conduct annual road safety audits at high crash locations to identify contributing roadway factors and inform appropriate safety countermeasures.	All	Immediately	Department of Transportation and Parking (City Roads), Hudson County (County Roads)		
DDS9	Create a publicly available geocoded database of traffic safety infrastructure to evaluate effectiveness for reducing fatal and severe injury crashes.	All	Immediately	Department of Transportation and Parking		
DDS10	Conduct annual data analysis of Vision Zero progress.	All	Within two years	Department of Transportation and Parking	Police Department	
DDS11	Create a Vision Zero Dashboard crash reporting tool	All	Immediately	Department of Transportation and Parking	Mayor's Office	
DDS12	Create a Near Miss Dashboard and reporting tool	All	Immediately	Bike Hoboken	Department of Transportation and Parking	
DDS13	Develop evaluation program to inform the success of demonstration and capital projects	All	Immediately	Department of Transportation and Parking	Hoboken Engineering Division	

Anticipated Impact	Performance Metric	Can be Accomplished with a Reallocation of Current Resources	Can be Accomplished with Existing Grant Programs	Can be Accomplished with Existing Resources	Secured Funding
High	Number of road safety audits completed	Yes	Yes	Yes	Yes
Moderate	Geocoded database updated annually	Yes	No	No	No
High	City shall continue to use data collection to track progress against desired Vision Zero outcomes annually and shall update the Vision Zero Action Plan in five years.	Yes	Yes	Yes	Yes
Moderate	Create a dashboard of reported crashes that describes key crash factors and party information; include planned and programmed projects on the dashboard.	Yes	Yes	Yes	Yes
Moderate	Create a near-miss dashboard and review monthly		Yes	No	
Moderate	Budget data collection time and expenses in capital projects; Measure crash rate before and after installation, prevailing speed, compliance with traffic control, and community perception.	Yes	Yes	Yes	

ID	Action	Primary Mode Adressed	Timeframe	Lead to Completion	Primary Support	Additional Support
DDS14	Reform staff evaluation methods	All	Immediately	Mayor's Office		
DDS15	Regularly assess crash data, identify crash hot spots, and prioritize improvement areas. Use this information to inform budget appropriations or grant application priorities.	All	Within two years	Department of Transportation and Parking	Hoboken Engineering Division	
DDS16	Create a shared central location for Vision Zero Data to ensure access, consistency in reporting, data analysis and research	Bicycle	Within two years	Department of Transportation and Parking	Police Department	
DDS17	Identify a minimum of 10 locations and conduct biannual bicycle and pedestrian counts at high crash locations.	Bicycle	Immediately	Department of Transportation and Parking	Bike Hoboken	Bike JC
DDS18	Limit traffic stops to behaviors that cause fatal and serious crashes	All	Immediately	Police Department		
DDS19	Assess environmental conditions, such as land use, associated with impaired driving	Driving	Immediately	Department of Community Development	Police Department	
DDS20	Create a process to pilot, evaluate, and make permanent innovative traffic safety projects or programs, such as shared space interventions, protected intersections, and others.	All	Within two years	Department of Transportation and Parking	City Engineer's Office	Hoboken PD

Anticipated Impact	Performance Metric	Can be Accomplished with a Reallocation of Current Resources	Can be Accomplished with Existing Grant Programs	Can be Accomplished with Existing Resources	Secured Funding
High	Change job descriptions and evaluation criteria to reflect success in advising projects from a systemic safety lens		No	Yes	
High	Number of Capital Improvement Projects with a safety component; funding for safety projects	Yes	Yes	Yes	Yes
High	Develop a collaborative system so Vision Zero team has easy access to 311, trauma and Parking Utility reports	Yes	No	No	Yes
Moderate	Locations identified; biannual counts	Yes	Yes	Yes	Yes
Moderate	Annual report		Yes	Yes	
Moderate	Report summarizing the location of last drink in imparied driving crashes		Yes	Yes	
High	Number of demonstration or pilot projects evaluated; number of demonstration or pilot projects made permanent.				

